Photographs BYWAY IMAGES



Figure 1 - Downtown Wilmington at Roadney Square, 11th Street at Market, Segment 1.



Figure 2 - The expansive center median of Bancroft Parkway viewed from Kennett Pike, Segment 5.




Figure 3 - Kennett Pike at the University of Delaware's Goodstay Center, Segment 6.



Figure 4 - Kennett Pike in the vicinity of the A.I. du Pont Middle School, Segment 6.



Figure 5 - Winterthur, the quintessential estate landscape of the Brandywine Valley Scenic Byway with its rolling fields and woodlands, beyond, Segment 8.




Figure 6 - The historic Lower Brandywine Presbyterian Church and cemetery accross from Winterthur in Segment 9.



Figure 7 - Magnificent linden trees planted along Kennett Pike south of Centreville, Segment 9.




Figure 8 - Kennett Pike in the Village of Centreville, Segment 10.



Figure 9 - The open fields of the Oberod Conference Center adjacent to Kennett Pike in Segment 11, north of Centreville.



Figure 10 - The winding character of Montchanin Road at the northern end of the Byway, Segment 12.



Figure 11 - Montachnin Road north of Smith Bridge Road, Segment 12.



Figure 12 - Montchanin Road near Center Meeting Road, Segment 13.



Figure 13 - Looking east across Montchanin Road as it approaches the intersection with Adams Dam Road, Segment 14.



Figure 14 - Brandywine Creek State Park at the intersection of Montchanin Road and Adams Dam Road, Segment 14.



Figure 15 - Winterthur's east side along Montchanin Road, Segment 14



Figure 16 - A promenade above the creek in Brandywine Park within the City of Wilmington.



Figure 17 - The Stone Water Tower in Rockford Park along the Brandywine Creek within the City of Wilmington.



Figure 18 - The Brandywine Creek



Figure 19 - Valley Green Park in New Castle County on Campbell Road (Route 82), one-half-mile west of Kennett Pike.




Figure 20 - An open field north of Greenville.




Figure 21 - Black Gum trees adjacent to the creek.



Figure 22 - Woodlands adjacent to Montchanin Road




Figure 23 - The narrow, rural, woodland character of roads within the Byway.