DELAWARE STATE HISTORIC PRESERVATION OFFICE 15 THE GREEN, DOVER, DE 19901



CULTURAL RESOURCE SURVEY SURVEY UPDATE FORM

CRS # N0148	B O
-------------	------------

HISTORIC NAME/FUNCTION: Brinkle-Maxwell House
 ADDRESS/LOCATION: 29 E Main Street, Newark, Delaware, 19702
 CURRENT CONDITION: excellent good fair poor demolished
 INTEGRITY: The original windows have been replaced with vinyl sash windows. The screened porch on the east elevation has been enclosed and a wood balustrade added to the roof.

5. SETTING INTEGRITY: The setting of the property remains mainly unchanged since it was surveyed as part of the 1974 Christiana Historic District National Register Nomination.

6. FORMS ADDED (give number of forms completed for each):

#:	Form:	List property types:
1	CRS 2 Main Building Form	Dwelling
0	CRS 3 Secondary Building Form	N/A
0	CRS 4 Archaeological Site Form	N/A
0	CRS 5 Structure (Building-Like) Form	N/A
0	CRS 6 Structure (Land Feature) Form	N/A
0	CRS 7 Object Form	N/A
0	CRS 8 Landscape Elements Form	N/A
1	CRS 9 Map Form	N/A
0	CRS 14 Potential District Form	N/A

7. SURVEYOR INFORMATION:

Surveyor name:	Patti Kuhn/Sarah Groesbeck	
Principal Investigator name:	Patti Kuhn	
Principal Investigator signature:	Patticken	
Organization:	The Louis Berger Group	Date: June 2012
doc # 20-01-00-05-02	USE BLACK INK ONLY	crs- 10

8. OTHER NOTES OR OBSERVATIONS:

The Brinkle Maxwell House is a contributing resource in the Christiana Historic District, which was listed on the National Register of Historic Places in 1974. The house is significant as the only brick Federal-style dwelling in Christiana.

The property is also being evaluated or reassessed for its National Register eligibility or listing status. This evaluation assessment is triggered by the federal undertaking initiated by DelDOT and the Federal Highway Administration as part of the SR 1 Roth Bridge to Interstate 95, Capacity Improvement Project (T200511001; Federal Aid NH-N067(26)). Further referenced information on this property as well as other in the vicinity, can be seen in the Architectural Evaluation entitled, "Architectural Survey Report, SR 1 Widening, New Castle County, Delaware."

9. STATE HISTORIC CONTEXT FRAMEWORK (check all appropriate boxes; refer to state management plan(s)):

a)	Time period(s)	 Pre-European Conta Paleo-Indian Archaic Woodland I Woodland II 	ct
		1600-1750∀ Contact Period (N 1630-1730∀ Exploration and F 1730-1770∀ Intensified and Du 1770-1830∀ Early Industrializat 1830-1880∀ Industrialization a 1880-1940∀ Urbanization and 1940-1960∀ Suburbanization a	rontier Settlement urable Occupation ition and Early Urbanization Early Suburbanization
b)	Geographical zone	 Piedmont Upper Penins Lower Penins Coastal Urban (City of 	ula/Cypress Swamp
c)	Historic period theme	≥(s)	
		AgricultureForestryTrapping/HuntingMining/QuarryingFishing/OysteringManufacturingRetailing/WholesalingFinanceProfessional Services	Transportation and Communication Settlement Patterns and Demographic Changes Architecture, Engineering and Decorative Arts Government Religion Education Community Organizations Occupational Organizations Major Families, Individuals and Events

	Æ	DELAWARE STATE H 1	ISTORIC PRES 5 THE GREEN,		
	CULTURAL RESOURCE MAIN BUILDING FORM	SURVEY	CRS #	N01480.001	
1.	ADDRESS/LOCATION: 29 E Main St	reet, Newark, Delaware, 197	02		
2.	FUNCTION(S): historic single-fai	mily dwelling	current single-fa	amily dwelling	
3.	YEAR BUILT: Pre- CIRCA?: X	ARCHITECT/BUILDER:	Unknown		
4.	STYLE OR FLOOR PLAN: Federal	l			
5.	INTEGRITY: original site	moved			
	<u>if moved, from where</u> N/A		other location	on's CRS #	<u>year</u> N/A
	N/A list major alterations and additions wit	h years (if known)	N/A		N/A year
	a. 1 story additions to E and N elevation b. 1 1/2-story addition to W elevation	ons			1925 19 th C
_			· · □		
6.	CURRENT CONDITION: excellen	t 🛛 good 🗌	fair 🔄	poor 📋	
7.	DESCRIPTION: (Describe the resource blanks.)	as completely as possible.	Use N/A for not a	pplicable; leave	no
	a. Overall shape: Rectangle Additions: There have been three wing was likely constructed in the porch on the E elevation and the 1 constructed in 1925	e 19 th Century. According to	n block of the dwe a previous surve	y form, the encl	ory W osed
	b Structural system (if known): brid	k masonry			
	c. Foundation: materials: stone basement: full partial		ent 🗌		
	d. Exterior walls (original if visible&	any subsequent coverings)	stucco veneer		
	e. Roof: shape: gable materials: asphalt shingle cornice: box with molded trim dormers: gable dormers on main chimney: location(s): Interior, en		cco veneer		
8.	type 6/6, 9/9, 12 trim covered w	s on main block, 2 on W add 2/12 replacement double-hu 1/ stucco paneled on 1 st story, operab	ng vinyl sash	story	2

Facade (cont'd)

3)	Door(s)	3
	location	W end of main block, E addition, center of W addition
	type	6 paneled door on main block, double-leaf wood doors with 15 glazed lights
	on E addition	, metal storm door on W addition (other door not visible)
	trim	reeded surrounds and arched transom over door on main block
4)	Porch(es)	granite doorsill on main entranace

- b. Side: Direction: East
 - 1) Bays 2

2)	Windows	2 on second floor
	fenestratio	on 2 windows on 2 nd floor, enclosed porch windows not visible
	type	not visible
	trim	not visible
	shutters	not visible
3)	Door(s)	Not visible
,	location	Not visible
	type	Not visible
	trim	Not visible
4)	Porch(es)	Enclosed 1 story full-width, flat roof with wood balustrade

c. Side: Direction: West

1)	Bays	Not visible
2)	Windows	Not visible
	fenestration	Not visible
	type	Not visible
	trim	Not visible
	shutters	Not visible
3)	Door(s)	Not visible
	location	Not visible
	type	Not visible
	trim	Not visible
4)	Porch(es)	Not visible

d. Rear: Direction: North

1)	Bays	Not visible
2)	Windows	Not Visible
	fenestration	Not visible
	type	Not visible
	trim	Not visible
	shutters	Not visible
3)	Door(s)	Not Visible
	location	Not visible
	type	Not visible
	trim	Not visible
4)	Porch(es)	Not Visible

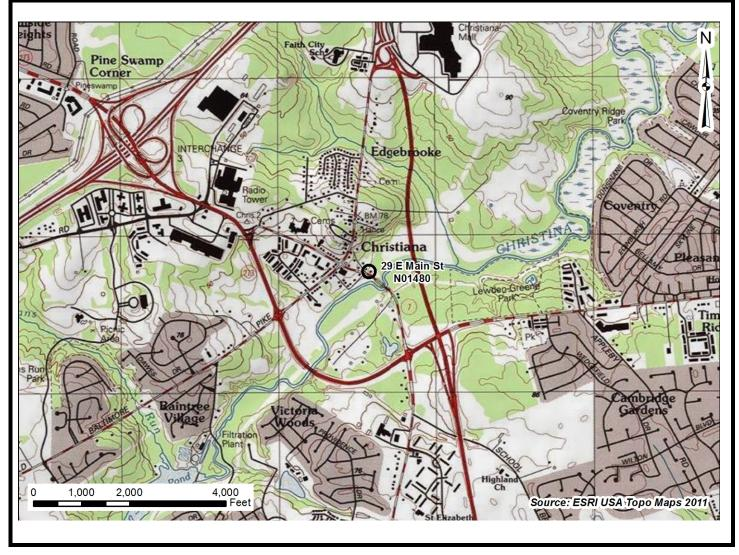
- 9. INTERIOR: Not accessible
- 10. LANDSCAPING: Mature trees front the house and foundation plantings are located along the façade. A brick walk leads to the doors on facade.
- 11. OTHER COMMENTS: N/A

A fr				DE	LAWARE STATE H			ERVATION DOVER, D	
		CULTURAL RI MAP FORM	ESOUF	RCE SUR	VEY		CRS #	N01480	
	m								
1.	ADDRE	SS/LOCATION:	29 E N	/lain Street	t, Newark, Delaware,	19702			
2.	NOT FC	OR PUBLICATION		reason:					
3.	LOCAT	ION MAP:							

Indicate position of resource in relation to geographical landmarks such as streams and crossroads.

(attach section of USGS quad map with location marked or draw location map)

INDICATE NORTH ON SKETCH



INDICATE NORTH ON PLAN



DELAWARE STATE HISTORIC PRESERVATION OFFICE

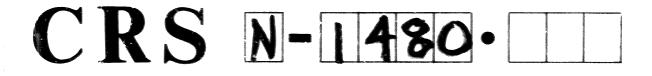
PHOTOGRAPHIC INVENTORY

CRS #	N01480	Date	5/21/2012	Photo Roll #	n/a	Surveyor	S Groesbeck & P Kuhn	
Descript	Description Façade (south elevation) of main building (.001) looking north							
Negative	Negative location (if other than SHPO)							
Attach c	Attach contact print(s):							





Use black ink and completely fill each box. Entries above the ruled line will appear on fiche labels,





STATE OF DELAWARE DIVISION OF HALL OF RECORDS + DOVER + 1998T HISTORICAL & CULTURAL AFFAIRS FICHE TITLE FRAME

Date ordered:

Date filmed:

Camera:

Operator's Signature:

The images on this microfiche are unaltered photocopies of the material contained in the survey files, Bureau of Archaeology and Historic Preservation-



Map Number (Road House) BRINKER- MALKURII HOUSE Name : Hundred: Wile Clay Creek Town: Christiana



County: New Castle

2-story brick lôth century

BIBLIOGRAPHY:

Bennett, page Vallandingham, page Water Resources, page WPA Guide, page Eberlein and Hubbard, page 149 Hammond, page_ Lewis, entry_ Betty Harrington MacDonald, page_ HABS, entry______ Historical Marker number_ National Register, date_

Other bibliography:

NCCo Plan vol-11-1967

STATE OF DELAWARE DEPARTMENT OF STATE DIVISION OF HISTORICAL AND CULTURAL AFFAIRS HISTORIC PRESERVATION PROGRAM

INVENTORY of historic sites, bibliographical record card



See Also: N.1475

CULTURAL RESOURCE SURVEY LOCUS IDENTIFICATION FORM DELAWARE HISTORIC PRESERVATION OFFICE HALL OF RECORDS DOVER, DELAWARE 19901 (302) 678-5314	Form CRS-3 FOR OFFICE USE ONLY CRS no. <u>N-1480</u> Quad <u>Newwrk</u> E SPO map no. <u>8-9-33</u> Hundred <u>whiteClay</u> Cr.
YOUR NAME:	TELE:
YOUR ADDRESS:	
ORGANIZATION (if any):	DATE:
1. TYPE OF LOCUS: a. structure c. archa	
b. district d. other	
2. NAME OF LOCUS: Brinkle-Maxwell !	
3. STREET LOCATION: <u>29 E. Main St.</u>	
4. OWNER'S NAME: <u>Clement Noble</u>	
ADDRESS: above	
5. THREATS TO LOCUS: (check more than one if neces	
a. none known 📈 d. devel	
b. zoning e. deter	
c. roads f. other	
6. SURROUKDINGS OF LOCUS: (check more than one if	
a. fallow field d. sca	-
b. cultivated field e. den	
c. woodland f. oth	ier
7. REPRESENTATION ON OTHER SURVEYS:	
	NO
	NO
8. USE REVERSE FOR SKETCH MAP AND COMMENTS. Please indicate position of locu geographical landmarks such as s	

PRE HAL DOV	URAL RES CTURAL I LAWARE HI ESERVATIO LL OF REC VER, DELA 02) 678-5	DATA STORI N OFF ORDS WARE	FORM C TCE				RS no.	Nawa . <u>8-9-</u>	RO WRE.
				COMPLETELY					
				_ b. base				4	
ч.		. 1041 4						<u> </u>	
e.	structu	iral s	system		8413487487487-19-19-19-19-19-19-19-19-19-19-19-19-19-			annan fer- en alle alle formander formander for	
f.	roof co	mstru	uction						
	-Barge and a distance of the								10. (Sin - Side signify any spectra second
g.									
				description	3				
h.	see	in		ation	eard d.	deteriora	-3-2010-00000000000000000000000000000000	_	
h.	see	in a. b.	vestig excellent_	ation .	eard d. e.	demolishe		20-	
h. 2. COI	See	in a. b. c.	excellent_ fair good	ation .	eard d. e. f.	demolishe site dest	d royed	20-	
h. 2. COI	See	in a. b. c. a.	excellent_ fair good original s	ation :	eard d. e. f. b.	demolishe site dest moved	d royed		
h. 2. COI	See	in a. b. c. a.	excellent_ fair good original s	ation .	eard d. e. f. b.	demolishe site dest moved	d royed		
h. 2. COI	See	a. b. c. a. c.	excellent_ fair good original s if moved,	ation :	d. e. f. b. om where	demolishe site dest moved	d royed	-	
h. 2. COI	See	a. b. c. a. c.	excellent_ fair good original s if moved,	ation of the second sec	d. e. f. b. om where	demolishe site dest moved	d royed	-	

a.	barn		h. sard	iens
	carriage house			lscape features
	garage			
	privy			
e.	shed		J. UUNC	r
f.	greenhouse			
g.	shop			
. DATE	OF INITIAL CONST	RUCTION: 00. V	32	
	DER:			
. BRIE	FLY DESCRIBE THE (RIGINAL AND SUBSED	JENT USES	OF THE STRUCTURE INCLUDING
5168	FICANT ASSOCIATIO	MS:		
. PRIN	VRY REFERENCES:			
. PRIN	NRY REFERENCES:			
. PRIN	NRY REFERENCES:			
. PRIN	NRY REFERENCES:			
. PRIN	VRY REFERENCES:			
. PRIN	NRY REFERENCES:			
. PRIN	VRY REFERENCES:			
. PRIN	VRY REFERENCES:			
. PRIN	NRY REFERENCES:			
. PRIN	NRY REFERENCES:			

INVESTIGATION CARD HISTORIC PRESERVATION PROGRAM DIVISION OF HISTORICAL AND CULTURAL AF: INS TOPOGRAPHIC __ QUAD: Newark East

HUBDRED: White Clay Creek Rence: Manuel Marker SUBJECT: Gohn Mead House / 29 2. Aain "t. Christiana

ADDRESS: 29 E. Main "t. Christiana

OWNER: Clement Noble (past 5 yrs.)

TENANT:

INVESTIGATOR: B. Haurer DATE: Feb. 7, 1974

REMARKS: History: According to "Delaware Today" mag. Apr-Nay 68 this house was owned owned by John Read, father of GeoRead. John & his wife are buried in nearby Presbyterian church yard. Central portion of house was oldest, wing was added & used as slave quarters. Stucco was applied to hide mismatch of exterior brick. Porches were added in1925.

A1

Exterior:common bond brick(7) stucco covered. lacres.double chimney linked at roof level.single chimney over 'slave quarters'.Front door recessed with reeded side panels.molding on side matches that of fireplace(pic.5)shutters-raised flush panels downstairs, louvred on 2nd & 3rd fl.Gable dormers main section & slave quarters.(pic.1) 7 durant letter

Interior:doors are crossabible type thruout house. door leading from hall to slave quarters is double door.side facing hall is cross & bible and otherside is

> nail studded (pic.3)random width,soft pine floor: thruout. 6in. mide chair ralling and ceiling mold ing thruout. orig. fl plan- side entrance hall with staircase up. 2 rooms down and 3 up. 1 attic

Entrance mail: ran length of orig. house. 2 doors lead to main quarters on Rt. and 2 on Lt. to slave Q., 15,25 door to cellar under side of stairs.stair rail is high tiger maple & same up to attic. Side of staircase as raised flush panel Pic.4

S.E. room 1st flo-parlour. fireplace has warming oven shoulder high in rt. side wall(pic5)-indows 6/6 N.E.room - fireplace with hearth bricks laid in sand.

similar warming oven as parlour(pic6)
upstairs: stairway has landing with window.small bed
room(over entrance door area) no fireplace.

n.e. & S.E. have fireplaces.windows 6/6

attic: 1 room. 12 to 14 in fl. boards. walls common brick(7)

cellar: 1 fireplace. walls of rubble stone with brick culumns- 4 on S. wall & 3 on N. wall.floor is

rough cement. some martise and tenon construction Slave Q. own front and rear entrance.2 rooms S.W. and N. W. Latter room has well-now dirt filled. this wing also used as cobbler shop. reported to have burned several times. Now modernized

Comment: Orig. section little changed. Good house for preservation if others were to be saved. Comers do not plan to modernize


House dates to 1732





J.E. PARLOR

NAIL STUDDED DOOR



DINING RM.

File: Brinkle-Maxwell House

11-1480

May 2, 1973

Mr. Jacob L. Greer 29 East Main Street Christiana, Delaware 19702

Dear Mr. Green:

In response to your recent request for information pertaining to the Brinkle-Maxwell House, I have prepared the enclosed summary of the research conducted in 1974.

Investigative studies for 29 East Main Street proved to be extremely complex, but after careful examination of original manuscripts the following information was abstracted from the documented noted.

Since the title trace for this property was complicated, please fuel free to notify me if documented revisions are necessary.

Thank you.

Sincerely yours,

Madeline Dunn Hite Historic Preservation Aide Sureau of Archaeology and Historic Preservation

MOH/51

Enclosure

Title Chain

.

1.		May 1, 1969 Indenture (H-82-p295) Grantor: Isabella D. Sinclair Grantee: Clement H. Noble Conveys lots with buildings in Christiana and notes that they were the same lands & premises which were conveyed to Isabella
		D. Sinclair by Deed of Albert H. Haubein December 18, 1957.
2.	Date:	18 December, 1957
	Document:	Indenture (H-61-p333) Grantor: Albert H. Haubein
		Grantee: Isabella D. Sinclair
	Notation:	Conveys lots in Christiana and records that they were the same
		properties which Charles M. Hackett and Dorothy E (wife) deeded to Albert H. Haubein & wife.
з.	Date:	24 March, 1950
	Document:	Indenture (W-49-p581)
		Grantor: Charles M. Hackett
	Notations	Grantee: Albert H. Haubein & Wife Same properties in Christiana which William R. Gregg &
	watimo.	Catharine S. Gregg conveyed to Charles & Dorothy Hackett in 1946.
4.	Date:	8 August, 1946
	Document:	Indenture (11-46-p455)
		Grantor: William R. Grega & Catharine S. (Wife)
		Grantee: Charles M. Hackett & Dorothy E. (Wife) Same properties which William E. & Catharine Greeg obtained
	Notation:	from 7 separate deeds from the heirs of Ella C. Moore.
		a) Indenture: G-45 p.33
		Date: 3 March, 1945
		Grantor: Elizabeth S. Noore Baker & Thomas I. (husband)
		b) Indenture: F-45 p.152 Date: 13 March, 1945
		Grantor: James T. Noore
		c) Indenture: P-45 p.154
		Date: 13 March, 1945
		Grantor: Charles F. Noore
		d) Indenture: G-45 p.39
		Date: 13 March, 1945 Grantor: Louise L. Moore Burnett & Francis A. (husband)
		e) Indenture: G-45 p.35
		Date: 15 Narch, 1945
		Grantor: Faul A. Dunsmore & Ella C. Moore (Mife)
		f) Indenture: G-45 p.43
		Date: 21 May, 1945
		Grantor: John W. Moore
		q) Indenture: A-45 p.263 Date: 21 May, 1945
		Grantor: John %. Noore

,13 March, 1945 5. Date: Document: Indenture (F-45 p. 152) Grantor: James T. Noore Grantee: William R. Gregg Notation: same premises with dwelling house which William J. W. Hance & Edith (Wife) deeded to Ella C. Moore in 1927. 13 April, 1927 6. Date: Document: Indenture (2-34 p. 267) Grantor: William J. W. Mance & Ddith (Wife) Grantee: Ella C. Moore & John M. Moore (husband) Notation: Same premises which Delaware S. Wright (sheriff) deeded to William J. W. Hance in 1927. 16 February, 1927 7. Date: Document: Indenture (2-34 p.39) - complicated Notation: Sheriff sale which notes that Edith G. Hance wife of William J.Y. Hance in suit against Wilmington Trust Company administrator of Samuel D. Forbes deceased. Debt of \$1500 resulted in sale of lot with brick messuage, wharves, storehouses and marsh, meadows, situated in Christiana. Mention is made that William J. W. Mance had purchased the lots on October 26, 1903 as highest bidder from Benry Stafford, New Castle County sheriff for \$550. 25 August, 1933 9. Date: Document: Indenture (7-12 p.128) Grantor: George S. May Grantee: Samuel D. Forbes Notation: A log with brick message, wharves, store houses, marsh, meadow conveyed. Same premises which George W. Hudders conveyed to Georges. May in 1877. 2 June, 1977 9. Date: Document: Indenture (X-10 p. 466) Grantor: George M. Mudders & Sarah E. (Mife) Grantee: George S. May Notation: Same lands which George W. Hudders purchased of Mary R. Lattimer in 1970. 23 December, 1870 10. Date: Document: Indenture (0-9 p. 414) Grantor: Mary R. Latimer Grantee: George V. Pudders Notation: Lot with brick messuage, wharves, store houses, marsh, situated in Christiana. Same lands which Mary R. Matimer bought from James Arnstrong on December 20, 1870 and intended to be recorded. 10 September, 1870 11. Date: Document: Indenture (N-9-284) Grantor: James Armstrong (Sheriff) Grantee: Nary R. Latimer Notation: Reference is made to a Superior Court Case in which Mary R. Lattimer was suing Levein M. Coston & Sarah G. Cortney (wife) for a \$2,504 debt. Therefore the property with a brick messuage was conveyed to Latimer. It was also noted that the property in question was purchased by Costen from Latimer in 1343.

12.	Date:	10 June, 1843
	Document:	Mortgage Agreement (Archives C-5 #83)
		Levein M. Costen & Wife to Mary R. Latimer
	Notation:	Brick messuage, wharves, store houses, marsh, meadows in
		Christiana Bridge to be conveyed to Costen for \$4,000 - \$2,000
		to be paid by June 1844 and the remaining \$2,900 to be paid off
		semi-annually. It was also noted that this was the same brick
		messuage, store houses, wharf and property which Caleb Rendall
		sold to Abraham Egbert on June 9, 1819.
13.	Date:	9 June, 1310
	Document:	Indenture (I-3 p. 444)
		Grantor: Caleb Kendall & Flizabeth ("ife)
		Grantee: Abraham Bobert
lot	ation:	It was recorded that the property's brick messuage, wharves,
		store houses had been deeded to Caleb Kendal in 1909 by Thomas
		Hollingsworth and his wife Ann as well as Samuel Hollingsworth
		and his wife Sarah; joint owners.
14.	Date:	25 Harch, 1809
	Document:	Indenture (G-3-p.6)
		Grantor: Caleb Kendall & Elizabeth (wife)
		Grantee: Thomas & Samuel Hollingsvorth
	Notation:	Caleb Kendall is apparently bound unto Thomas & Samuel
		Hollingsworth by obligations totalling 56,000. The property was
		thereby conveyed to Thomas & Samuel Hollingsworth in lieu of
		financial obligation and was apparently reconveyed to Kendall
		and his wife once the financial obligation was met.

Examination of the property's manuscripts beyond this point "roved to be extremely complex. The earlier documents reviewed indicated that the property adjoining the old manship house lot of Dr. Jones was owned by the following individuals:

Date:	24 May, 1799
Document:	Indenture (T-2 p.158)
	Grantor: James Boyde
	Crar.cee: David Nivin
Notation:	Several parcels conveyed note property bounded by the corner of
	Dr. Jone's mansion house lot and reference is made to Maxwell's
	brick house as a boundary for a narrow strip of land between the
	two structures.
Date:	1787-1799
Document:	Indenture (H-2 p. 321)
	Grantor: John Brinkle, Jr.
	Grantee: Solopon Maxwell
Notation	It is a complicated transaction by which John Brinkle, Jr. conveys
	the brick messuage, then in the tenure of John McDowell to Solomon
	Maxwell a merchant at Christiana Bridge for 650 pounds.
	and the analysis is not of an "Design of Deparament" dated 22

Specific mention is made of an "Article of Agreement" dated 23 May, 1737 in which terms were agreed upon by Brinkle, Jr. 4 Maxwell. Prior to 1736 an "Article of Consideration" enabled a James Partridge to convey a messuage & upland in Christiana to Brinkle, Sr. for 1400 pounds as well as other property in Kent County and a shallop names "Honest Endeavor."

An Acto of Assembly in accordance with a deed dated March 12, 1789 legally conveyed the property to Isaian Wharton & Elizabeth (Wife & Widow of John Brinkle).

On February 21, 1786 John Brinkle, Jr. (who became of age) petitioned the Orphan's Court to appoint surveyors to value and divide the property among the respective heirs of John Brinkle, Sr. - John, "illiam, Charles, Ann & Mary.

Notes pertaining to Solomon Maxwell.

New Castle Chancery Case A#4 recorded that Solomon Maxwell & Levi Adams; jointly manipulated a shalloping business. An agreement of partnership was officially made on January 15, 1793. They received, stored and delivered wheath for Brandywine Millers.

Solomon Maxwell died on April 1, 1793 and the estate was granted to Elizabeth Maxwell, his wife. Administrators were David Nivin, James Couper & Robert Eakin.

After 1793 Levi Hollingsworth joined the firm of Maxwell, Adams & Company.