# **DELAWARE STATE HISTORIC PRESERVATION OFFICE** 15 THE GREEN, DOVER, DE 19901 CULTURAL RESOURCE SURVEY N01592 CRS # SURVEY UPDATE FORM 1. HISTORIC NAME/FUNCTION: Silver Hill Farm 2. ADDRESS/LOCATION: Bear Christiana Road & Christiana Meadows Road, Bear, Delaware 19701

3.	CURRENT CONDITION:	excellent 🛛	good 🗌	fair 🗌	poor 🗌	demolished
----	--------------------	-------------	--------	--------	--------	------------

- INTEGRITY: A screened porch on south elevation has been removed and a former half-enclosed porch on 4. the east side of south elevation has been fully enclosed. The interior of the converted to office space for apartment management.
- SETTING INTEGRITY: All associated farm buildings have been demolished and the house is now 5. surrounded by apartment buildings.

### 6. FORMS ADDED (give number of forms completed for each):

#:	Form:	List property types:
0	CRS 2 Main Building Form	N/A
0	CRS 3 Secondary Building Form	N/A
0	CRS 4 Archaeological Site Form	N/A
0	CRS 5 Structure (Building-Like) Form	N/A
0	CRS 6 Structure (Land Feature) Form	N/A
0	CRS 7 Object Form	N/A
0	CRS 8 Landscape Elements Form	N/A
1	CRS 9 Map Form	N/A
0	CRS 14 Potential District Form	N/A

#### 7. SURVEYOR INFORMATION:

Surveyor name:	Patti Kuhn/Sarah Groesbeck	
Principal Investigator name:	Patti Kuhn	
Principal Investigator signature:	Pattickun	
Organization:	The Louis Berger Group	Date: June 2012
c # 20-01-00-05-02	USE BLACK INK ONLY	CRS- <b>10</b>

#### 8. OTHER NOTES OR OBSERVATIONS:

In 1988 Silver Hill Farm was determined eligible under Criterion C as a "rather singular architectural expression of the process of rebuilding and revival that characterized much of north-central Delaware's nineteenth century agricultural history" (Architectural Investigations on State Route 7, Bowers 1988:39).

The property is also being evaluated or reassessed for its National Register eligibility or listing status. This evaluation assessment is triggered by the federal undertaking initiated by DelDOT and the Federal Highway Administration as part of the SR 1 Roth Bridge to Interstate 95, Capacity Improvement Project (T200511001; Federal Aid NH-N067(26)). Further referenced information on this property as well as other in the vicinity, can be seen in the Architectural Evaluation entitled, "Architectural Survey Report, SR 1 Widening, New Castle County, Delaware."

9. STATE HISTORIC CONTEXT FRAMEWORK (check all appropriate boxes; refer to state management plan(s)):

a)	Time period(s)	<ul> <li>Pre-European Cont</li> <li>Paleo-Indian</li> <li>Archaic</li> <li>Woodland I</li> <li>Woodland II</li> </ul>	act
		1600-1750∀ Contact Period (I 1630-1730∀ Exploration and 1730-1770∀ Intensified and D 1770-1830∀ Early Industrializ 1830-1880∀ Industrialization 1880-1940∀ Urbanization and 1940-1960∀ Suburbanization	Frontier Settlement urable Occupation ation and Early Urbanization Early Suburbanization
b)	Geographical zone	🗌 Coastal	sula sula/Cypress Swamp f Wilmington)
c)	Historic period theme	≥(s)	
		AgricultureForestryTrapping/HuntingMining/QuarryingFishing/OysteringManufacturingRetailing/WholesalingFinanceProfessional Services	Transportation and Communication Settlement Patterns and Demographic Changes Architecture, Engineering and Decorative Arts Government Religion Education Community Organizations Occupational Organizations Major Families, Individuals and Events

### DELAWARE STATE HISTORIC PRESERVATION OFFICE 15 THE GREEN, DOVER, DE 19901

CULTURAL RESOURCE SURVEY

**CRS #** N01592

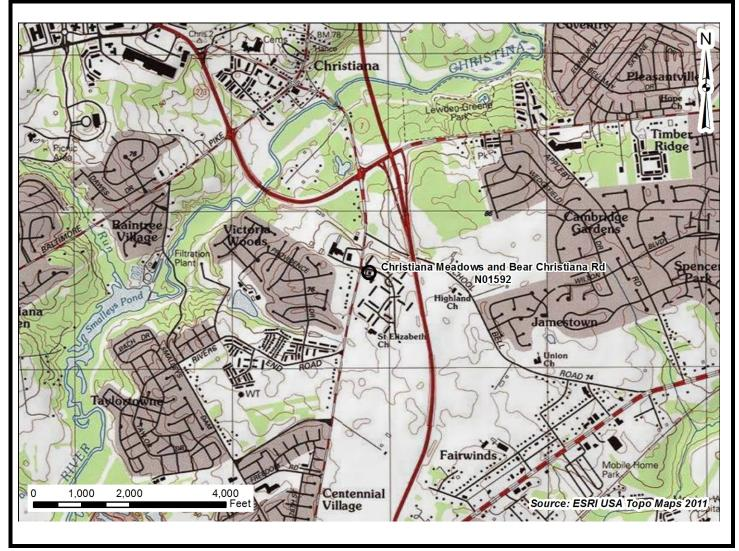
MAP FORM

- 1. ADDRESS/LOCATION: Bear Christiana Road & Christiana Meadows Road, Bear, Delaware 19701
- 2. NOT FOR PUBLICATION reason:
- 3. LOCATION MAP:


Indicate position of resource in relation to geographical landmarks such as streams and crossroads.

(attach section of USGS quad map with location marked or draw location map )

### INDICATE NORTH ON SKETCH



#### INDICATE NORTH ON PLAN



### DELAWARE STATE HISTORIC PRESERVATION OFFICE

## PHOTOGRAPHIC INVENTORY

CRS #	N01592	Date	5/22/2012	Photo Roll #	n/a	Surveyor	S Groesbeck &
							P Kuhn

Description Façade (south elevation) of main building (.001) looking north; West elevation of main building (.001) looking east

Negative location (if other than SHPO)

Attach contact print(s):





# DELAWARE STATE HISTORIC PRESERVATION OFFICE

# PHOTOGRAPHIC INVENTORY

CRS #	N01592	Date	5/22/2012	Photo Roll #	n/a	Surveyor	S Groesbeck & P Kuhn
Descripti	ion Northeast co	rner of r	nain building	g (.001) looking	southwes	t	
Negative	location (if other	than SI	HPO)				

Attach contact print(s):





Use black ink and completely fill each box. Entries above the ruled line will appear on fiche labels.

CRS N-1592.



STATE OF DELAWARE

DIVISION OF FIALL OF RECORDS • DOVER • 19903

HISTORICAL & CULTURAL AFFAIRS

FICHE TITLE FRAME

Date ordered:

Camera:

Date filmed:

Operator's Signature:

The images on this microfiche are unaltered photocopies of the material contained in the survey files, Bureau of Archaeology and Historic Preservation-




CULTURAL RESOURCE SURVEY LOCUS IDENTIFICATION FORM DELAWARE HISTORIC PRESERVATION OFFICE HALL OF RECORDS DOVER, DELAWARE 19901 (302) 678-5314	Form CRS-3 FOR OFFICE USE ONLY CRS no. <u>Naman E</u> Quad <u>Naman E</u> SPO map no. <u>200-33</u> Hundred <u>Naman E</u>
YOUR NAME:	TELE:
YOUR ADDRESS:	
ORGANIZATION (if any):	DATE:
1. TYPE OF LOCUS: a. structure c. archae	
b. district d. other	
2. NAME OF LOCUS: <u>Filler Hill Forms</u>	
3. STREET LOCATION: <u><u><u></u><u><u></u><u><u></u><u><u></u><u><u></u></u><u></u><u><u></u><u></u><u></u><u><u></u><u></u><u></u><u></u><u></u><u></u></u></u></u></u></u></u></u>	
4. OWNER'S NAME: Mr. Palph E. Larse	
ADDRESS:	
5. THREATS TO LOCUS: (check more than one if necess	
a. none known 🔬 d. develo	
b. zoning e. deter	
c. roads f. other	
6. SURROUNDINGS OF LOCUS: (check more than one if	
a. fallow field d. sca	
b. cultivated field 📝 e. den	
c.woodland f. oth	er
7. REPRESENTATION ON OTHER SURVEYS:	
TITLE:	NO
TITLE:	
TITLE:	NO
8. USE REVERSE FOR SKETCH MAP AND COMMENTS. Please indicate position of locu geographical landmarks such as s	ue in relation to streams and roads.

STR	LTURAL RES RUCTURAL D DELAWARE HIS PRESERVATION	STORIC		Form CRS- FOR OFFICE USE ONLY CRS no. $\frac{N-1592}{Nectoarb} \in \mathbb{R}$
	HALL OF RECO DOVER, DELAN (302) 678-53	¥ARF 19901	e e e e e e e e e e e e e e e e e e e	SPO map no. 8-9-33 Hundred
			COMPLETELY AS POSSI	
				c. no. of bays <u>3</u>
	e. structu	ral system		
	f. roof co	nstruction <u>S</u>	ate.	
	q. plan sh	ape (sketch if r	necessary)	
	h. general	ape (sketch if r architectural c un block	description:	dition to one story frame)
	h. general Tomo <b>21</b> Do	architectural a	description: 15 1882 ad ad bouse( d.	dition to one along trame) deteriorated demolished
	h. general Tomo <b>21</b> Do	architectural a un block un origin a. excellent_	description: 15 1882 ad ad bouse( d. d.	frame)
	h. general Tomo <b>21</b> Do	architectural of an block of of off a. excellent b. fair c. good a. original s	description: 15 1882 ad al bouse( 	<pre>deteriorated demolished</pre>
2.	h. general	architectural of an block a. excellent_ b. fair c. good a. original so c. if moved, w	description: IS 1882 ad al bouse( d. e. f. ite b. when and from where alterations and de	<pre>deteriorated demolished site destroyed</pre>

INVESTIGATION CARD tt. HISTORIC PRESERVATION PROGRAM DIVISION OF HISTORICAL AND 11 2 1 2 1 CULTURAL AFFAIRS TOPOGRAPHICAL QUAD: Rewarkton HUNDRED: HAte Chan Greek Ken-Castic Hundred SUBJECT: School Heir Farmer Forke EEERS p.21" ET March " pt => ADDRESS: OWNER: The falge & Farces TENANT: X Baum DATE: Jonay 28, 1979 INVESTIGATOR: "Efficience how canved wooden number wader sources of rated roof. REMARKS: Pouch have & pilaston buch common bond facaste with walt under book hoof and langed curves. State root. The near of force was built previous to 1882 and have been completely renovated. The interest have two recommended

down, two rooms and level. Silver was hulder of part in 1882.



"1882" ON - 12 - MASE



Original direlling prior to 1882 addition- Iron down, 2 up. "Silver Hill Farm "- The harsons - mindows changed.