DELAWARE STATE HISTORIC PRESERVATION OFFICE 15 THE GREEN, DOVER, DE 19901



CULTURAL RESOURCE SURVEY SURVEY UPDATE FORM

CRS # N015	99
------------	----

1. HISTORIC NAME/FUNCTION: U.A.M.E. Cemetery

- 2. ADDRESS/LOCATION: Northeast Corner Of Bear Christiana Rd & School Bell Rd, Bear, Delaware, 19701
- 3. CURRENT CONDITION: excellent good fair poor demolished
- 4. INTEGRITY: The integrity of the U.A.M.E. Cemetery has not changed significantly since the previous survey. The area has been kept relatively clear of vegetation and those headstones remaining are visible. A metal post and plastic mesh fence has been erected around the cemetery to restrict access.
- 5. SETTING INTEGRITY: The property is no longer associated with the Old Fort Church, which originally was located on School Bell Road but was moved to N Old Baltimore Pike in 1897. Apartment buildings have been built to the north and east of the cemetery.
- 6. FORMS ADDED (give number of forms completed for each):

#:	Form:	List property types:
0	CRS 2 Main Building Form	N/A
0	CRS 3 Secondary Building Form	N/A
0	CRS 4 Archaeological Site Form	N/A
0	CRS 5 Structure (Building-Like) Form	N/A
0	CRS 6 Structure (Land Feature) Form	N/A
0	CRS 7 Object Form	N/A
1	CRS 8 Landscape Elements Form	Cemetery
1	CRS 9 Map Form	N/A
0	CRS 14 Potential District Form	N/A

7. SURVEYOR INFORMATION:

Surveyor name:	Patti Kuhn/Sarah Groesbeck	
Principal Investigator name:	Patti Kuhn	
Principal Investigator signature:	Patticken	
Organization:	The Louis Berger Group	Date: June 2012
doc # 20-01-00-05-02	USE BLACK INK ONLY	crs- 10

8. OTHER NOTES OR OBSERVATIONS:

According to the site form, the cemetery was determined eligible for the National Register of Historic Places in October 1976. National Register boundaries of the resource are the property boundaries.

The property is also being evaluated or reassessed for its National Register eligibility or listing status. This evaluation assessment is triggered by the federal undertaking initiated by DelDOT and the Federal Highway Administration as part of the SR 1 Roth Bridge to Interstate 95, Capacity Improvement Project (T200511001; Federal Aid NH-N067(26)). Further referenced information on this property as well as other in the vicinity, can be seen in the Architectural Evaluation entitled, "Architectural Survey Report, SR 1 Widening, New Castle County, Delaware."

9. STATE HISTORIC CONTEXT FRAMEWORK (check all appropriate boxes; refer to state management plan(s)):

a)	Time period(s)	 Pre-European Con Paleo-Indian Archaic Woodland I Woodland II 	act
		1600-1750∀ Contact Period (1630-1730∀ Exploration and 1730-1770∀ Intensified and I 1770-1830∀ Early Industriali 1830-1880∀ Industrialization 1880-1940∀ Urbanization an 1940-1960∀ Suburbanization	Frontier Settlement Durable Occupation zation and Early Urbanization d Early Suburbanization
b)	Geographical zone	Coastal	sula sula/Cypress Swamp of Wilmington)
c)	Historic period them	≥(s)	
		Agriculture Forestry Trapping/Hunting Mining/Quarrying Fishing/Oystering Manufacturing Retailing/Wholesaling Finance Professional Services	 Transportation and Communication Settlement Patterns and Demographic Changes Architecture, Engineering and Decorative Arts Government Religion Education Community Organizations Occupational Organizations Major Families, Individuals and Events

DELAWARE STATE HISTORIC PRESERVATION OFFICE 15 THE GREEN, DOVER, DE 19901

Northeast Corner Of Bear Christiana Rd & School Bell Rd, Bear, Delaware, 19701



1.

CULTURAL RESOURCE SURVEY LANDSCAPE ELEMENTS FORM

2.	TYPE/FUNCTION/NAME: Old Fort UAME Cemetery	
3.	YEAR BUILT: 0 CIRCA?: 🛛	
	list major alterations and additions with years (if known) a. N/A	<u>year</u> N/A
	b. N/A	N/A
4.	DESIGNER: original <u>N/A</u> alteration(s) N/A	
5.	STYLE: <u>N/A</u>	
6.	CURRENT CONDITION: excellent good fair poor	

- 7. RELATIONSHIP TO OTHER PROPERTIES: The cemetery was historically associated with the Old Fort Church, which originally was located on School Bell Road. The church moved to N Old Baltimore Pike in 1897.
- 8. DESCRIPTION:
 - a) Scenic views/vistas: N/A

ADDRESS/LOCATION:

b) Circulation system: N/A

c) Spatial subdivisions: Any original spatial organization in terms of headstone placement is no longer visible. Headstones are broken or have been lost. One fenced-in area is located near the center of the plot.

- d) Paving material(s): N/A
- e) Utilities: N/A
- f) Water elements: N/A

g) Vegetation: The area is covered with plants and grass. The east, south, and north areas of the property are covered with mature trees.

h) Other: The area is enclosed by a metal post and plastic mesh fence on the west and south, and a metal fence to the north and east.

DELAWARE STATE HISTORIC PRESERVATION OFFICE 15 THE GREEN, DOVER, DE 19901

CULTURAL RESOURCE SURVEY

CRS # N01599

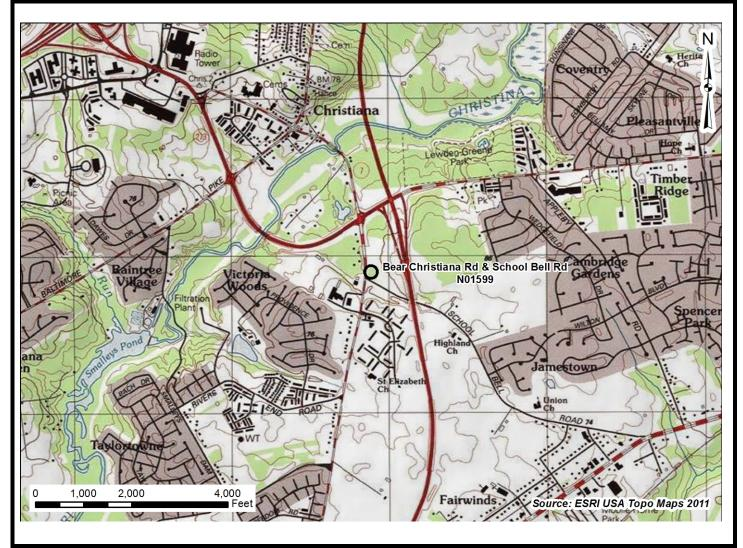
MAP FORM

- 1. ADDRESS/LOCATION: Northeast Corner Of Bear Christiana Rd & School Bell Rd, Bear, Delaware, 19701
- 2. NOT FOR PUBLICATION reason:
- 3. LOCATION MAP:

Indicate position of resource in relation to geographical landmarks such as streams and crossroads.

(attach section of USGS quad map with location marked or draw location map)

INDICATE NORTH ON SKETCH



INDICATE NORTH ON PLAN



DELAWARE STATE HISTORIC PRESERVATION OFFICE

PHOTOGRAPHIC INVENTORY

CRS #	N01599	Date	5/22/2012	Photo Roll #	n/a	Surveyor	S Groesbeck & P Kuhn	
-------	--------	------	-----------	--------------	-----	----------	-------------------------	--

Description West end of cemetery looking east; South end of cemetery looking northeast

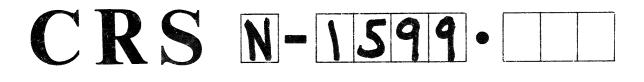
Negative location (if other than SHPO)

Attach contact print(s):



BEGIN AFRICAN CHURCH

Use black ink and completely fill each box. Entries above the ruled line will appear on fiche labels.





STATE OF DELAWARE DIVISION OF HALL OF RECORDS • DOVER • 19901 HISTORICAL & CULTURAL AFFAIRS FICHE TITLE FRAME.

Date ordered:

Camera:

Date filmed:


Operator's Signature:

The images on this microfiche are unaltered photocopies of the material contained in the survey files, Bureau of Archaeology and Historic Preservation-



CULTURAL RESOURCE SUR LOCUS IDENTIFICATION DELAWARE HISTORIC PRESERVATION OFFICE HALL OF RECORDS DOVER, DELAWARE 19901 (302) 678-5314	Form CRS-3 FOR OFFICE USE ONLY CRS no. <u>A-1599</u> Quad <u>Newark</u> SPO map no. <u>X-9-33</u> Hundred <u>Arculoum</u>
YOUR NAME:	TELE:
DRGANIZATION (if any):	DATE:
	c. archaeological site
	an Methodist Church
	TFI F:
	TELE:
	eck more than one if necessary)
	e known d. developers
	ing e. deterioration
	ds f. other
	(check more than one if necessary)
	low field d. scattered buildings
	tivated field e. densely built up
	dland f. other
7. REPRESENTATION ON OTH	
TITLE:	<u>NO.</u>
	NO
	NO
8. USE REVERSE FOR SKETC	
Plea	indicate position of locus in relation to

AR	ULTURAL RESOURCE SI CHAEOLOGICAL SITE DELAWARE HISTORIC PRESERVATION OFFICE HALL OF RECORDS DOVER, DELAWARE 1990 (302) 678-5314	FORM	FOR OFFICE USE ONLY CRS no.
1.		tion and evidence for site: しつのふっと、しにとしつこう に	C. Com Mitter S
2.	COLLECTION OF MATERI	AL FROM SITE:	
	SURFACE COLLECTION:	By Whom	Date:
			Date:
	7707110		D. 4
	TESTING:		Date:
	EXCAVATION:		Date:
3.	CULTURAL AFFILIATION		
	News	anan contra i S	
4.	TEMPORAL PERIODS REF	RESENTED:	



INVESTIGATION CARD HISTORIC PRESERVATION PROGRAM DIVISION OF HISTORICAL AND CUITURAL APPENING TOPOGE FRICEL QUAD: Levane Last

HundenD: Lew Castle

SUEJECT: Atrican Union Church

ADDRESS:

OWNER:

TENANT:

INVESTIGATOR: S; Juich DATE: 2/ 15/ 74

REMARKS: On Leers map # 21 of New Castle bundred the site of African Faller Surch was litted.en the site is now overgrown but the headstone of deverend william williams who died in 1878 at age 66 still stands.

procession of some the