				DELAW	ARE ST			SERVATION OF , DOVER, DE 1	-
			RESOURCE				CRS #	N03947	
1.	HISTORI	C NAME/FUNC	ION: Idalia I	Manor					
2.	ADDRES	S/LOCATION:	1870 S. Dupo	nt Highway	, Middlet	own, Delawa	ire 19709		
3.	CURREN	T CONDITION:	excellent	good		fair 🗌	poor 🗌	demolished	I 🗌
4.	INTEGRI	TY: Few, if any	, changes have	been made	e to the p	property since	e it was last s	surveyed in 2006.	
5.	SETTING	BINTEGRITY: N	lo noticeable cl	nanges hav	e been n	nade to the p	roperty since	e it was last surve	yed

6. FORMS ADDED (give number of forms completed for each):

#:	Form:	List property types:
0	CRS 2 Main Building Form	N/A
0	CRS 3 Secondary Building Form	N/A
0	CRS 4 Archaeological Site Form	N/A
0	CRS 5 Structure (Building-Like) Form	N/A
0	CRS 6 Structure (Land Feature) Form	N/A
0	CRS 7 Object Form	N/A
0	CRS 8 Landscape Elements Form	N/A
1	CRS 9 Map Form	N/A
0	CRS 14 Potential District Form	N/A

7. SURVEYOR INFORMATION:

Surveyor name:	Patti Kuhn/Sarah Groesbeck	
Principal Investigator name:	Patti Kuhn	
Principal Investigator signature:	Pattickun	
Organization:	The Louis Berger Group	Date: June 2012
c # 20-01-00-05-02	USE BLACK INK ONLY	crs- 10

in 2006.

8. OTHER NOTES OR OBSERVATIONS:

Listed on the National Register in 1985 as part of the "Rebuilding St. Georges Hundred, New Castle County, 1850-1880" Multiple Property Nomination. The building was resurveyed in 2006 as part of the U.S. Route 301 Corridor Study, Cultural Resources Planning Study. The building was found at that time to retain historic integrity sufficient to be considered an eligible resource.

The property is also being evaluated or reassessed for its National Register eligibility or listing status. This evaluation assessment is triggered by the federal undertaking initiated by DelDOT and the Federal Highway Administration as part of the SR 1 Roth Bridge to Interstate 95, Capacity Improvement Project (T200511001; Federal Aid NH-N067(26)). Further referenced information on this property as well as other in the vicinity, can be seen in the Architectural Evaluation entitled, "Architectural Survey Report, SR 1 Widening, New Castle County, Delaware."

9. STATE HISTORIC CONTEXT FRAMEWORK (check all appropriate boxes; refer to state management plan(s)):

a)	Time period(s)	 Pre-European Co Paleo-Indian Archaic Woodland I Woodland II 	ntac	t
		1600-1750∀ Contact Period 1630-1730∀ Exploration an 1730-1770∀ Intensified and 1770-1830∀ Early Industria 1830-1880∀ Industrializatio 1880-1940∀ Urbanization a 1940-1960∀ Suburbanizatio	d Fr d Dui lizat on ar nd E	ontier Settlement rable Occupation ion nd Early Urbanization Early Suburbanization
b)	Geographical zone	Coastal	insu	la Ia/Cypress Swamp Wilmington)
c)	Historic period them	e(s)		
		Agriculture Forestry Trapping/Hunting Mining/Quarrying Fishing/Oystering Manufacturing Retailing/Wholesaling Finance Professional Services		Transportation and Communication Settlement Patterns and Demographic Changes Architecture, Engineering and Decorative Arts Government Religion Education Community Organizations Occupational Organizations Major Families, Individuals and Events

DELAWARE STATE HISTORIC PRESERVATION OFFICE 15 THE GREEN, DOVER, DE 19901

CULTURAL RESOURCE SURVEY

CRS # N03947

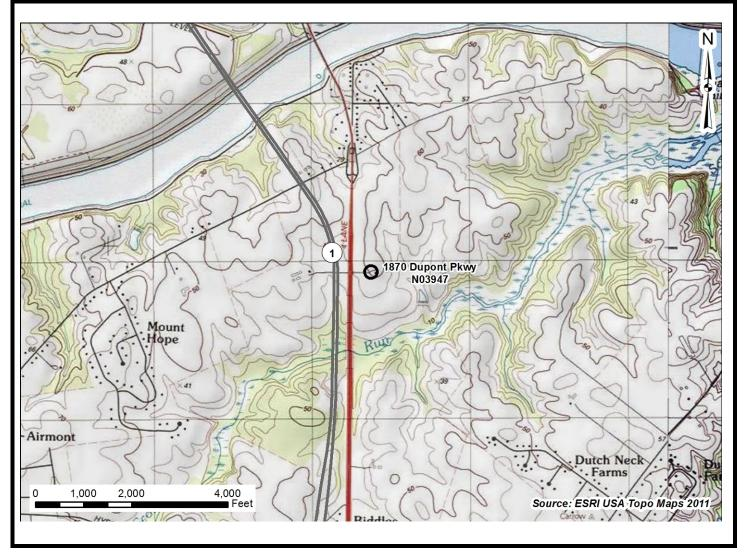
MAP FORM

- 1. ADDRESS/LOCATION: 1870 S. Dupont Highway, Middletown, Delaware 19709
- 2. NOT FOR PUBLICATION reason:
- 3. LOCATION MAP:


Indicate position of resource in relation to geographical landmarks such as streams and crossroads.

(attach section of USGS quad map with location marked or draw location map)

INDICATE NORTH ON SKETCH



INDICATE NORTH ON PLAN



DELAWARE STATE HISTORIC PRESERVATION OFFICE

PHOTOGRAPHIC INVENTORY

CRS #	N03947	Date	5/22/2012	Photo Roll #	n/a	Surveyor	S Groesbeck & P Kuhn	
	tion Southeast c (.001) looking so			ng (.001) lookin	g northw	vest; Northeas	t corner of main	
Negative	e location (if othe	er than S	HPO)					

Attach contact print(s):



DELAWARE STATE HISTORIC PRESERVATION OFFICE

PHOTOGRAPHIC INVENTORY

CRS #	N03947	Date	5/22/2012	Photo Roll #	, , , , , , , , , , , , , , , , , , ,		S Groesbeck & P Kuhn

Description West and south elevations of barn (.002) looking northeast and modern outbuilding

Negative location (if other than SHPO)

Attach contact print(s):



DELAWARE STATE HISTORIC PRESERVATION OFFICE 15 THE GREEN, DOVER, DE 19901

CRS N03947.



CULTURAL RESOURCE SURVEY SURVEY UPDATE FORM

1. HISTORIC NAME/FUNCTION: Idalia Manor; Mrs. M.A. Osborne

- 2. ADDRESS/LOCATION: <u>1870 S. Dupont Highway</u>
- 3. CURRENT CONDITION: excellent 🗆 good 🗹 fair 🗂 poor 📃 demolished 🗆
- 4. INTEGRITY: A porch, deck and sunroom have been added to the south elevation of the dwelling.
- 5. SETTING INTEGRITY: A small frame milkhouse is no longer extant. The property is still surrounded by farmlands.

6. FORMS ADDED:

#:	Form:	List Property Types:
1	CRS02	Dwelling
1	CRS03	Granary/Corn Crib
1	CRS09	N/A

7. SURVEYOR INFORMATION:

Surveyor Name:	Lauren Archibald / Sr. Architectural Historian				
Principal Investigator Name:	Barbara Copp / Sr. Architectural Historian				
Principal Investigator Signature:	Bulbar M. Copp				
Organization:	A.D. Marble & Company Date: 8/3/2005				

8. OTHER NOTES OR OBSERVATIONS:

N03947.

CRS#

Listed in the National Register in 1985 as part of the "Rebuilding St. Georges Hundred, New Castle County, 1850-1880" Multiple Property Nomination.

9. STATE HISTORIC CONTEXT FRAMEWORK (check all appropriate boxes; refer to state management plan(s)):

- a) Time period(s)
- Pre-European Contact
- Paleo-Indian
- Archaic
- Woodland I
- Woodland II
- 1600-1750 Contact Period (Native American)
- 1630-1730 Exploration and Frontier Settlement
- 1730-1770 Intensified and Durable Occupation
- 1770-1830 Early Industrialization
- ✓ 1830-1880 Industrialization and Early Urbanization
- ✓ 1880-1940 Urbanization and Early Suburbanization
- 1940-1960 Suburbanization and Early Ex-urbanization
- 1960-2000 Deurbanization and Sprawl

b) Geographical zone

- Piedmont
 Upper Peninsula
- Lower Peninsula/Cypress Swamp
- 🗏 Coastal
- Urban (City of Wilmington)
- c) Historic period theme(s)
 - Agriculture
 - Forestry
 - Trapping/Hunting
 - Mining/Quarrying
 - Fishing/Oystering
 - Manufacturing
 - Retailing/Wholesaling
 - Finance
 - Professional Services
 - Other

- Transportation and Communication
- Settlement Patterns and Demographic Changes
- Architecture, Engineering and Decorative Arts
- Government
- Religion
- Education
- Community Organizations
- Occupational Organizations
- Major Families, Individuals and Events
- 🔄 Unknown

DELAWARE STATE HISTORIC PRESERVATION OFFICE 15 THE GREEN, DOVER, DE 19901

CULTURAL RESOURCE SURVEY MAIN BUILDING FORM CRS # N03947.01

1.	ADDRESS/LOCA	TION: 1	370 S. DuPo	nt Highway		
2.	FUNCTION(S):	historic	dwelling		current	dwelling
3.	YEAR BUILT:	1830 CII	RCA?: X	ARCHITECT/BUILDER	२: unkr	nown
	7.0					

4.	STYLE OR FLOOR PLAN:	Federal with later addition

5.	INTEGRITY:	original s	ite	moved					
	if moved, from w	here					other location	n's CRS #	<u>year</u>
	N/A						N/A		N/A
	N/A						N/A		N/A
	list major alterati					vear			
	a. porch deck wi	th facade							1990
	b. enclosed porch/sunroom on facade north end								2000
6.	CURRENT COND	TION:	excellent	good	x	fair	р	oor	

- 7. DESCRIPTION: (Describe the resource as completely as possible. Use N/A for not applicable; leave no blanks.)
 - a. Overall shape: rectangular with wing Stories: 2 Additions: large main block with smaller block to east
 - b Structural system (if known): brick/masonry
 - c. Foundation: materials: brick, also has water table basement: full partial X not visible no basement
 - d. Exterior walls (original if visible& any subsequent coverings): brick (original) walls, most walls stuccoed
 - e. Roof: shape: side gable materials: asbestos shingle cornice: wood dormers: 1 on center of main block chimney: location(s): 3 total - interior W end, 1 flush at gable end to E on main block, one at gable end on smaller block

8. DESCRIPTION OF ELEVATIONS:

- a. Facade: Direction: S
 - 1) Bays 5 on main block, 2 on smaller block
 - 2) Windows 13 total, both floors
 - fenestration irregular

type 6/6 and 6/1 primarily in larger block on 2nd floor, all replacement vinyl, 1/1 on 2nd floor smaller wing, 6/1 and paired modern on porch addition

trim wood frames

shutters paneled replacement shutters

Facade (cont'd)

- 3) Door(s) 1 location central on main (w
 - location central on main (west) block
 - type single, recessed door with transom, storm door in front trim wood
- 4) Porch(es) modern wood deck/porch added in later 20th c
- b. Side: Direction: enclosed porch/sunroom on facade north end
 - 1) Bays 1
 - 2) Windows 0
 - fenestration n/a (blank wall)

1

- type n/a trim n/a
- shutters
- 3) Door(s)
 - location on porch/sunroom (modern) type sliding glass doors (modern) trim vinyl

n/a

- 4) Porch(es) enclosed porch/sunroom this side
- c. Side: Direction: W
 - 1) Bays 2
 - 2) Windows 2 each on 1st, 2nd, and attic story

fenestratio	n
type	6/6, 6/1, 1/1
trim	wood
1 44	

- shutters panel, replacement
- 3) Door(s) 0 location n/a type n/a
 - trim n/a Porch(es)
- d. Rear: Direction: N

4)

- 1) Bays 5 on larger (west) block and 1 on smaller (east) block
- 2) Windows 4 on 1st and 2nd floor main block, in each floor east block fenestration irregular
 - type 6/6 and 1/1 on west block, 1/1 on east block
 - trim vinyl all replacement windows
 - shutters paneled, replacement type
- 3) Door(s)
 - location center of main (west) block
- type single, pedestrian door

1

- trim molded wood surround
- 4) Porch(es) concrete steps up to door

9. INTERIOR: not accessible

10. LANDSCAPING: n/a

11. OTHER COMMENTS: n/a

1	DELAWARE STATE HISTORIC PRESERVATION OFFICE 15 THE GREEN, DOVER, DE 1990						
	CULTURAL RESOURCE			CRS #	N03947.02		
1.	ADDRESS/LOCATION: 1870 S. Dupon	t Highway					
2.	FUNCTION(S): historic granary/cr	ib barn	_ current	storage			
3.	YEAR BUILT: CIRCA?: X	ARCHITECT/BUILDER	: <u>Unknov</u>	vn			
4.	STYLE/FLOOR PLAN:rectangular/ver	nacular					
5.	INTEGRITY: original site X	moved					
	<u>if moved, from where</u> N/A			riginal loc A	ation's CRS #	<u>year</u> N/A	
1	N/A		N	/Α		N/A	
	list major alterations and additions with a. N/A	<u>years (if known)</u>				<u>year</u> N/A	
	b. N/A					N/A	
6.	CURRENT CONDITION:	cellent go	od X bo		fair	poor	
7.	DESCRIPTION:	got			1411	poor	
	a. Structural system frame						
	b. Number of stories one-and-a-half (1.5)						
c. Wall coverings vertical wood planks and beaded siding							
	d. Foundation N/A						
	e. Roof structural system front gable, frame coverings asphalt shingle openings N/A	9					
8.	DESCRIPTION OF ELEVATIONS:						
	a. Facade: direction: S 1) bays: one (1) 2) windows: 1 added in loft - 4/4.	Bird house attached to	outside ne	xt to wind	ow		
	3) door(s): 1 barn door on tracks						
	4) other: slatted area for granary	on W side					

CRS # N03947

- b. Side: direction: E
 - 1) bays: 0
 - 2) windows: 0
 - 3) door(s): 0
 - 4) other: N/A

c. Side: direction: W

- 1) bays: 0
- 2) windows: 0
- 3) door(s): 0
- 4) other: ground floor is slatted for granary area
- d. Rear: direction: N
 - 1) bays: 1
 - 2) windows: 1- 4/4 window added in loft area
 - 3) door(s): sliding barn doors on track
 - 4) other: N/A
- 9. INTERIOR (if accessible):
 - a) Floor plan not accessible
 - b) Partition/walls not accessible
 - c) Finishes not accessible
 - d) Furnishings/machinery not accessible

USE BLACK INK ONLY



CULTURAL RESOURCE SURVEY MAP FORM DELAWARE STATE HISTORIC PRESERVATION OFFICE 15 THE GREEN, DOVER, DE 19901

CRS#:

N03947.

1. ADDRESS/LOCATION: 1870 S.

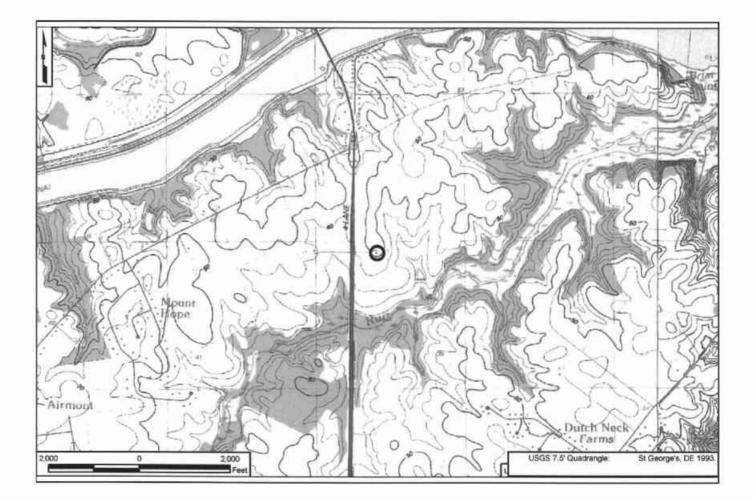
1870 S. Dupont Highway

2. NOT FOR PUBLICATION:

3. LOCATION MAP:

Indicate position of resource in relation to geographical landmarks such as streams and crossroads.

(attach section of USGS quad map with location marked or draw location map)



CRS#

<u>N03947.</u>

