DELAWARE STATE HISTORIC PRESERVATION OFFICE 15 THE GREEN, DOVER, DE 19901



CULTURAL RESOURCE SURVEY SURVEY UPDATE FORM

CRS # N05053

- 5. SETTING INTEGRITY: The location of this dwelling, now demolished, is within the right-of-way of State Route 1.
- 6. FORMS ADDED (give number of forms completed for each):

#:	Form:	List property types:
0	CRS 2 Main Building Form	N/A
0	CRS 3 Secondary Building Form	N/A
0	CRS 4 Archaeological Site Form	N/A
0	CRS 5 Structure (Building-Like) Form	N/A
0	CRS 6 Structure (Land Feature) Form	N/A
0	CRS 7 Object Form	N/A
0	CRS 8 Landscape Elements Form	N/A
1	CRS 9 Map Form	N/A
0	CRS 14 Potential District Form	N/A

7. SURVEYOR INFORMATION:

doc

Surveyor name:	Patti Kuhn/Sarah Groesbeck		
Principal Investigator name:	Patti Kuhn		
Principal Investigator signature:			
Organization:	The Louis Berger Group	Date:	June 2012
# 20-01-00-05-02	USE BLACK INK ONLY		crs- 10

8. OTHER NOTES OR OBSERVATIONS:

The property is also being evaluated or reassessed for its National Register eligibility or listing status. This evaluation assessment is triggered by the federal undertaking initiated by DelDOT and the Federal Highway Administration as part of the SR 1 Roth Bridge to Interstate 95, Capacity Improvement Project (T200511001; Federal Aid NH-N067(26)). Further referenced information on this property as well as other in the vicinity, can be seen in the Architectural Evaluation entitled, "Architectural Survey Report, SR 1 Widening, New Castle County, Delaware."

9. STATE HISTORIC CONTEXT FRAMEWORK (check all appropriate boxes; refer to state management plan(s)):

a)	Time period(s)	 Pre-European Contact Paleo-Indian Archaic Woodland I Woodland II
		1600-1750∀ Contact Period (Native American) 1630-1730∀ Exploration and Frontier Settlement 1730-1770∀ Intensified and Durable Occupation 1770-1830∀ Early Industrialization 1830-1880∀ Industrialization and Early Urbanization 1880-1940∀ Urbanization and Early Suburbanization 1940-1960∀ Suburbanization and Early Ex-urbanization
b)	Geographical zone	 Piedmont Upper Peninsula Lower Peninsula/Cypress Swamp Coastal Urban (City of Wilmington)
c)	Historic period theme	[s)
		AgricultureTransportation and CommunicationForestrySettlement Patterns and Demographic ChangesTrapping/HuntingArchitecture, Engineering and Decorative ArtsMining/QuarryingGovernmentFishing/OysteringReligionManufacturingEducationRetailing/WholesalingCommunity OrganizationsFinanceOccupational OrganizationsProfessional ServicesMajor Families, Individuals and Events

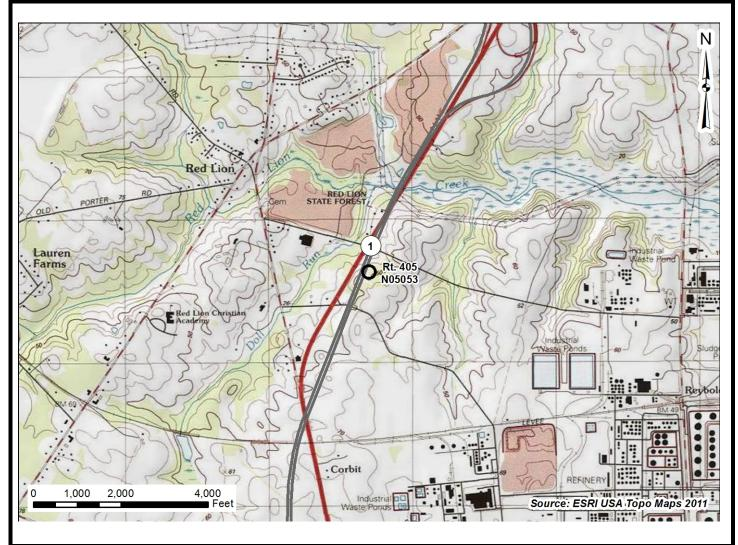
	DELAWARE STAT	ATE HISTORIC PRESERVATION OFFICE 15 THE GREEN, DOVER, DE 19901		
	CULTURAL RESOURCE SURVEY MAP FORM	CRS #	N05053	
1. ADDRESS/LOCATION: Rt. 405				
2. NOT FO	DR PUBLICATION 🗌 reason:			

3. LOCATION MAP:

Indicate position of resource in relation to geographical landmarks such as streams and crossroads.

(attach section of USGS quad map with location marked or draw location map)

INDICATE NORTH ON SKETCH



INDICATE NORTH ON PLAN



4. 1964 HISTORIC AERIAL:

INDICATE NORTH ON PLAN





Use black ink and completely fill each box. Entries above the ruled line will appear on fiche labels.

CRS N-5053.



STATE OF DELAWARE DIVISION OF HALL OF RECORDS • DOVER • 19901 HISTORICAL & CULTURAL AFFAIRS FICHE TITLE FRAME

Date ordered:

Camera:

Date filmed:

Operator's Signature:

The images on this microfiche are unaltered photocopies of the material contained in the survey files, Bureau of Archaeology and Historic Preservation-

Inventory



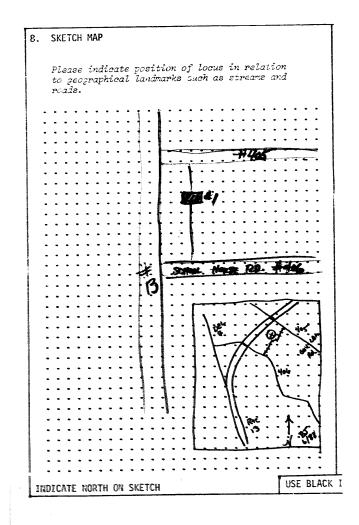
STATE OF DELAWARE DEPARTMENT OF STATE DIVISION OF HISTORICAL AND CULTURAL AFFAIRS BUREAU OF ARCHIVES AND RECORDS MANAGEMENT HALL OF RECORDS DOVER DELAWARE 19901

I hereby certify that the records herein reproduced as microfilm or micro-copies are true and exact copies of the original records and that the said microfilms have the same validity as the original records. The authority for photographic reproduction of records and the provision for their admissibility as legal evidence, is in accordance with Title 29, Section 532 of the Delaware Code.

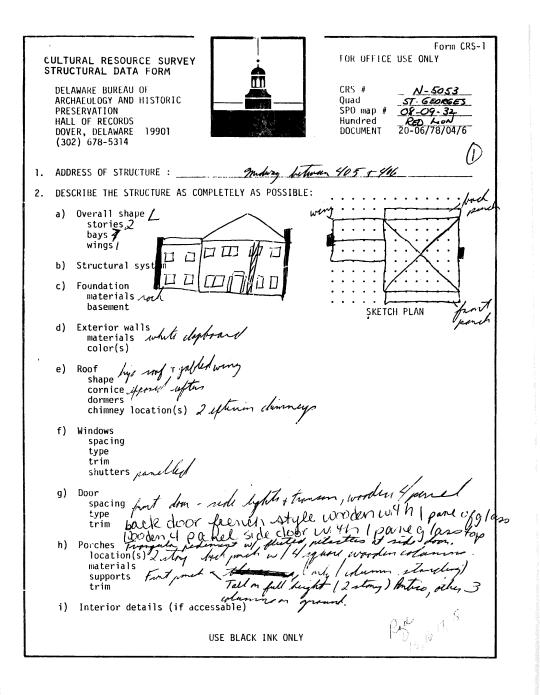
Same A. Mattern, Acting State Archivist and Records Administrator

CULTURAL RESOURCE SURVEY LOCUS IDENTIFICATION FORM DELAWARE BUREAU OF ARCHAEOLOGY AND HISTORIC PRESERVATION HALL OF RECORDS DOVER, DELAWARE 19901 (302) 678-5314	FORM CRS-3 FOR OFFICE USE ONLY CRS # Quad SPO map # Hundred DOCUMENT FORM CRS-3 N-5053 ST. George 5 SC-09-32 Red Laod 20-06/78/04/7
1. NAME OF LOCUS: Frome Herise	
2. STREET LOCATION: <u>Pd. 405</u>	
3. OWNER'S NAME:	
ADDRESS:	
4. TYPE OF LOCUS: a) structureb) district	c) archaeological site
d) other	
5. SURROUNDINGS OF LOCUS: (check more than one if neces	ssaryj
a) fallow fieldb) cultivated field	c) woodland
d) scattered buildings e) densely built up	o f) other
6. THREATS TO LOCUS: (check more than one if necessary)	
a) none knownb) zoningc) roads	d) developers
e) deterioration f) other	
7. REPRESENTATION ON OTHER SURVEYS:	
TITLE:	1
TITLE:	
TITLE:	#
8. YOUR NAME: Jandy Marvel	
YOUR ADDRESS: BUCKMANK Dr. Apt.	Mewark, De
ORGANIZATION (if any) ACC Planning De	pt. DATE: 1-26-79
USE BLACK INK ONLY	

N-5053



8.9



3.	CONDITION: good deteriorated	
4	remarks:	
	c) if moved, when and from where	
	<pre>d) list major alterations and dates (if known)</pre>	
5.	DATE OF INITIAL CONSTRUCTION:	
6.	ARCHITECT/BUILDER:	
7.	RELATED OUTBUILDINGS:	
	a) barnb) carriage housec) garaged) privy	
	e) shed f) greenhouse g) shop h) gardens	۰.
	i) icehouse j) springhouse k) other small have quist	:]
	describe: worden, gible roof, composition shingles,	
	aposed influs	
8.	BRIEFLY DISCUSS THE ORIGINAL AND SUBSEQUENT USES OF THE STRUCTURE. NOTE ANY ASSOCIATIONS WITH HISTORIC EVENTS OR PERSONS:	
9.	PRIMARY REFERENCES: (include location of reference)	
10.	SURVEYOR: John Enno DATE OF FORM: 1/21/79	
	USE BLACK INK ONLY	