DELAWARE STATE HISTORIC PRESERVATION OFFICE 15 THE GREEN, DOVER, DE 19901

CULTURAL RESOURCE SURVEY SURVEY UPDATE FORM

CRS# N05076

	and instrument									
1.	HISTORIC NAME/FUNCTION: Pig	jeon Poi	nt Farm							
2.	ADDRESS/LOCATION: Tybouts 0	orner Ro	oad, New	Castle,	DE 197	720				
3.	CURRENT CONDITION: excelle	nt 🗌	good		fair		poor		demolished	d 🛚
4.	INTEGRITY: The house formerly as	sociate	d with thi	s prope	erty ha	s been	demolis	shed.		
5.	SETTING INTEGRITY: What former	ly comp	rised this	s prope	rty is n	ow pa	rt of a la	rge sub	division.	
6. I	FORMS ADDED (give number of forn	s comp	leted for	each):						
	#: Form:			oropert	y types	S:				
	0 CRS 2 Main Building Form	'a	N/A N/A							
	0 CRS 3 Secondary Building F 0 CRS 4 Archaeological Site F		N/A N/A							
	0 CRS 5 Structure (Building-L									
	0 CRS 6 Structure (Land Feat									
	0 CRS 7 Object Form		N/A							
	0 CRS 8 Landscape Elements	Form	N/A							
	1 CRS 9 Map Form 0 CRS 14 Potential District Fo	rm	N/A N/A							
	ONO 147 OLGINIAI BISLIIGET		IVA							
7.	SURVEYOR INFORMATION:									
	Surveyor name:	Patti K	uhn/Sara	h Groe	sbeck					
	Principal Investigator name:	Patti K	uhn							
	Principal Investigator signature:									
	Organization:	The Lo	ouis Berg	er Grou	ıp			Dat	e: <u>June 201</u> 2	2
	_			. ON V					one 1	Λ

evaluation assessment Administration as part of Federal Aid NH-N067(26	ng evaluated or reassessed for its National Register eligibility or listing status. This is triggered by the federal undertaking initiated by DelDOT and the Federal Highway of the SR 1 Roth Bridge to Interstate 95, Capacity Improvement Project (T200511001)). Further referenced information on this property as well as other in the vicinity, itectural Evaluation entitled, "Architectural Survey Report, SR 1 Widening, New e."
. STATE HISTORIC CONT lan(s)):	EXT FRAMEWORK (check all appropriate boxes; refer to state management
a) Time period(s)	 □ Pre-European Contact □ Paleo-Indian □ Archaic □ Woodland I □ Woodland II
	1600-1750∀ Contact Period (Native American) 1630-1730∀ Exploration and Frontier Settlement 1730-1770∀ Intensified and Durable Occupation 1770-1830∀ Early Industrialization 1830-1880∀ Industrialization and Early Urbanization 1880-1940∀ Urbanization and Early Suburbanization 1940-1960∀ Suburbanization and Early Ex-urbanization
b) Geographical zone	 □ Piedmont □ Upper Peninsula □ Lower Peninsula/Cypress Swamp □ Coastal □ Urban (City of Wilmington)
c) Historic period them	e(s)
	Agriculture

8. OTHER NOTES OR OBSERVATIONS:

CRS#

N05076

DELAWARE STATE HISTORIC PRESERVATION OFFICE 15 THE GREEN, DOVER, DE 19901

CULTURAL RESOURCE SURVEY MAP FORM

CRS#	N05076	
CRS#	010001	

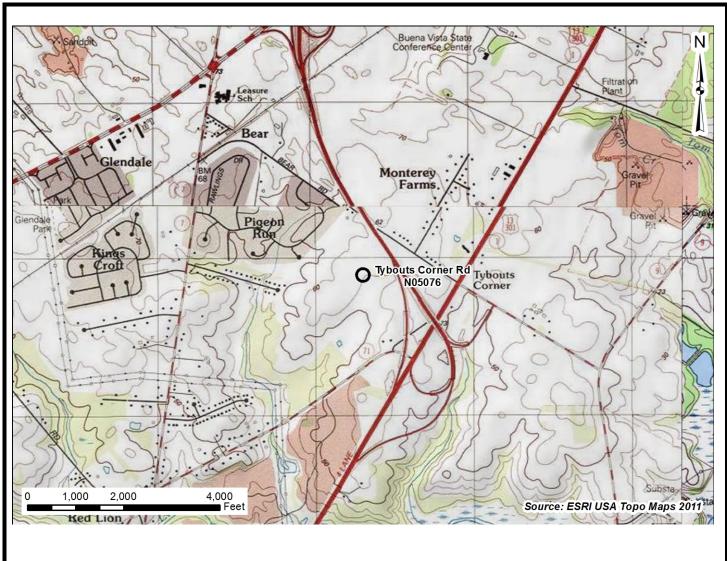
1.	ADDRESS/LOCATION:	Tybouts Corner Road
2	NOT FOR PURLICATION	l

3. LOCATION MAP:

Indicate position of resource in relation to geographical landmarks such as streams and crossroads.

(attach section of USGS quad map with location marked or draw location map)

INDICATE NORTH ON SKETCH



INDICATE NORTH ON PLAN



5. 1964 HISTORIC AERIAL:

INDICATE NORTH ON PLAN



BEGIN AGCX-Tybouts

Use black ink and completely fill each box. Entries above the ruled

Entries above the ruled line will appear on fiche labels

CRS N-5076.



STATE OF DELAWARE
DIVISION OF HALL OF RECORDS • DOVER • 19901
HISTORICAL & CULTURAL AFFAIRS
FICHE TITLE FRAME

Date ordered:

Camera:

Date filmed:

Operator's Signature:

The images on this microfiche are unaltered photocopies of the material contained in the survey files, Bureau of Archaeology and Historic Preservation-

Inventory



STATE OF DELAWARE DEPARTMENT OF STATE DIVISION OF HISTORICAL AND CULTURAL AFFAIRS BUREAU OF ARCHIVES HALL OF RECORDS MANAGEMENT HALL OF RECORDS DOVER, DELAWARE 19901

I hereby certify that the records herein reproduced as microfilm or micro-copies are true and exact copies of the original records and that the said microfilms have the same validity as the original records. The authority for photographic reproduction of records and the provision for their admissibility as legal evidence, is in accordance with Title 29, Section 532 of the Delaware Code.

Joanne A. Mattern, Acting State Archivist and Records Administrator

CULTURAL RESOURCE SURVEY LOCUS IDENTIFICATION FORM

DELAWARE BUREAU OF ARCHAEOLOGY AND HISTORIC PRESERVATION HALL OF RECORDS DOVER, DELAWARE 19901 (302) 678-5314



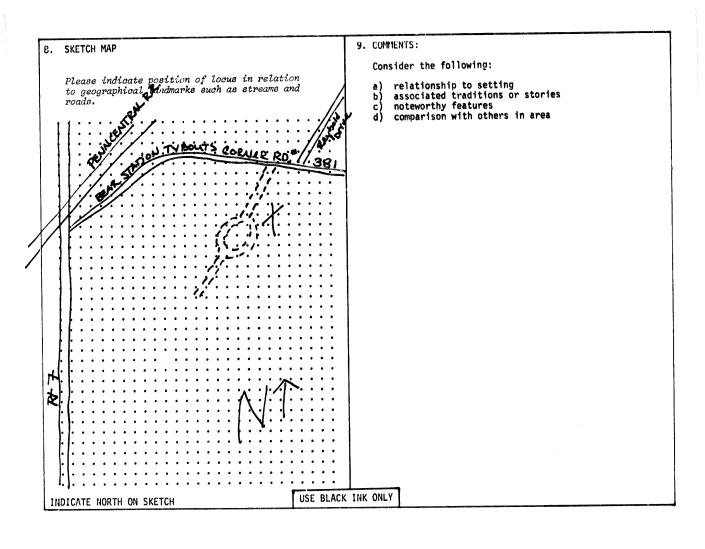
FORM CRS-3

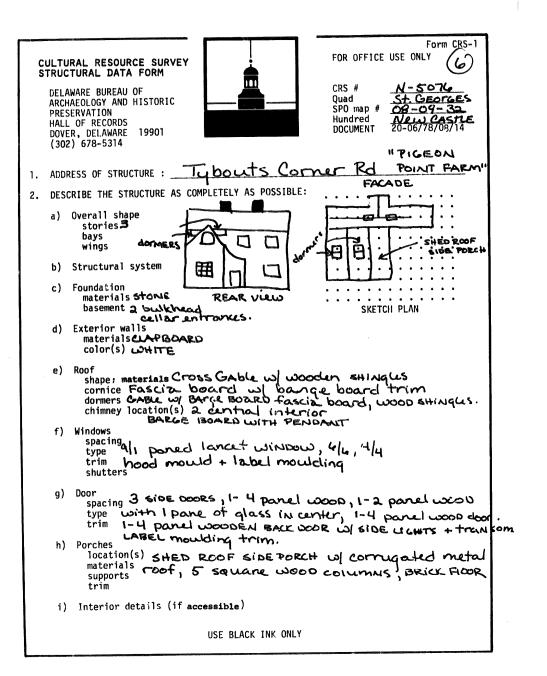
FOR OFFICE USE ONLY



1.	NAME OF LOCUS:
2.	STREET LOCATION: Tybouts Cone Rd
3.	CHAIRTIE NAME: COCKER S. CLISTEL IEL. # 884 75
	ADDRESS: D.O. BOY 46 St. GEORGE, Dr. 19733
4.	TYPE OF LOCUS: a) structure b) district c) archaeological site
	d) other
5.	SURROUNDINGS OF LOCUS: (check more than one if necessary)
	a) fallow fieldb) cultivated fieldc) woodland
	d) scattered buildings e) densely built up f) other
6	THREATS TO LOCUS: (check more than one if necessary)
٠.	a) none known b) zoning c) roads d) developers
	e) deterioration f) other
7.	REPRESENTATION ON OTHER SURVEYS:
	TITLE:
	TITLE:
	#
0	YOUR NAME: John Evans + Sandy Marutel. # 738-0194 YOUR ADDRESS: 149 E Cleveland Ove, Newark, DE
8.	VOLED ADDRESS: 149 E Cleveland Ove, Newark, DE
	ORGANIZATION (if any) NCC Planning Dept. DATE: 1/22/79
	ORGANIZATION (IT dily) /NCC 13

USE BLACK INK ONLY





3. CONDITION: good deteriorated
remarks:
4. INTEGRITY: a) original site b) moved
c) if moved, when and from where
d) list major alterations and dates (if known)
5. DATE OF INITIAL CONSTRUCTION:
6. ARCHITECT/BUILDER:
7. RELATED OUTBUILDINGS:
a) barn b) carriage house c) garage d) privy
e) shed <u>2</u> f) greenhouse <u>g</u>) shop <u>h</u>) gardens
i) icehouse j) springhouse k) other
describe: boun wooden w standing seam gable root, stone Foundation, exposed parters, GARAGE; WOODEN, GABLE COTTUGA Kd POOF, exposed rafters, I SIKD WOODEN.
BRIEFLY DISCUSS THE ORIGINAL AND SUBSEQUENT USES OF THE STRUCTURE. NOTE ANY ASSOCIATIONS WITH HISTORIC EVENTS OR PERSONS:
9. Primary References: (include location of reference).
10. Surveyor: Sandy Maure Date of Form: 1-22-79
USE BLACK INK ONLY

*