DELAWARE STATE HISTORIC PRESERVATION OFFICE 15 THE GREEN, DOVER, DE 19901

CULTURAL RESOURCE SURVEY SURVEY UPDATE FORM

CRS# N05086

1.	HISTORIC NAME/FUNCTION: St	ockton								
2.	ADDRESS/LOCATION: 932 Red	ion Road	d, New C	Castle,	DE 197	'20				
3.	CURRENT CONDITION: excelle	nt 🗌	good		fair		poor		demol	ished 🛚
4.	INTEGRITY: The dwelling and all outbuildings associated with this property have been demolished.					ned.				
5.	SETTING INTEGRITY: This former and Red Lion Road (State Route 7		s now I	ocated	within	an int	erchang	e for Sta	te Route	1, US 13,
6.	FORMS ADDED (give number of forn	s comple		-						
	#: Form:		List _I	propert	y types	S:				
	0 CRS 2 Main Building Form 0 CRS 3 Secondary Building F	orm	N/A N/A							
	0 CRS 4 Archaeological Site F		N/A							
	0 CRS 5 Structure (Building-L									
	0 CRS 6 Structure (Land Feat									
	0 CRS 7 Object Form		N/A							
	0 CRS 8 Landscape Elements	Form	N/A							
	1 CRS 9 Map Form 0 CRS 14 Potential District Fo		N/A N/A							
	U CRS 14 Potential District Fo	m	N/A							
7.	SURVEYOR INFORMATION:									
	Surveyor name:	Patti Ku	hn/Sara	h Groe	sbeck					
	Principal Investigator name:									
	Principal Investigator signature:									
	Organization:	The Lou	is Berg	er Grou	ıp			Date	e: June	2012
										40

evaluation assessment Administration as part Federal Aid NH-N067(20	is triggered by the federal u of the SR 1 Roth Bridge to In 6)). Further referenced inforn hitectural Evaluation entitled	nde nters natio	its National Register eligibility or listing status. This rtaking initiated by DelDOT and the Federal Highway tate 95, Capacity Improvement Project (T200511001; on on this property as well as other in the vicinity, rchitectural Survey Report, SR 1 Widening, New
STATE HISTORIC CON' n(s)):	TEXT FRAMEWORK (check a	all ap	ppropriate boxes; refer to state management
a) Time period(s)	Pre-European Co Paleo-Indian Archaic Woodland I Woodland II	ntad	et
	1600-1750∀ Contact Period 1630-1730∀ Exploration and 1730-1770∀ Intensified and 1770-1830∀ Early Industria 1830-1880∀ Industrialization 1880-1940∀ Urbanization a 1940-1960∀ Suburbanizatio	nd Fr d Du alizat on ar and E	rontier Settlement rable Occupation tion nd Early Urbanization Early Suburbanization
b) Geographical zone	☐ Coastal	insu	ıla ıla/Cypress Swamp Wilmington)
c) Historic period them	ne(s)		
	Agriculture Forestry Trapping/Hunting Mining/Quarrying Fishing/Oystering Manufacturing Retailing/Wholesaling Finance Professional Services		Transportation and Communication Settlement Patterns and Demographic Changes Architecture, Engineering and Decorative Arts Government Religion Education Community Organizations Occupational Organizations Major Families, Individuals and Events

8. OTHER NOTES OR OBSERVATIONS:

CRS# N05086

DELAWARE STATE HISTORIC PRESERVATION OFFICE 15 THE GREEN, DOVER, DE 19901

CULTURAL RESOURCE SURVEY MAP FORM

CRS# N	05086
--------	-------

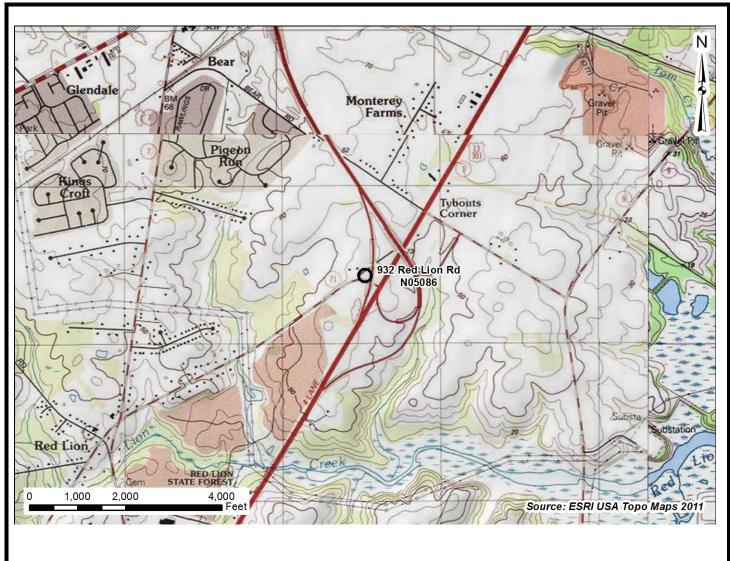
1.	ADDRESS/LOCATION:	932 Red Lion Road		
2.	NOT FOR PUBLICATION	reason:		

3. LOCATION MAP:


Indicate position of resource in relation to geographical landmarks such as streams and crossroads.

(attach section of USGS quad map with location marked or draw location map)

INDICATE NORTH ON SKETCH



INDICATE NORTH ON PLAN



5. 1964 HISTORIC AERIAL:

INDICATE NORTH ON PLAN









STATE OF DELAWARE DIVISION OF HALL OF RECORDS • DOVER • 19901 HISTORICAL & CULTURAL AFFAIRS TITLE FRAME

Date ordered:

Camera:

Date filmed:

Operator's Signature:

The images on this microfiche are unaltered photocopies of the material contained in the survey files, Bureau of Archaeology and Historic Preservation-

Inventory



STATE OF DELAWARE DEPARTMENT OF STATE DIVISION OF HISTORICAL AND CULTURAL AFFAIRS BUREAU OF ARCHIVES AND RECORDS MANAGEMENT HALL OF RECORDS DOVER, DELAWARE 19901

I hereby certify that the records herein reproduced as microfilm or micro-copies are true and exact copies of the original records and that the said microfilms have the same validity as the original records. The authority for photographic reproduction of records and the provision for their admissibility as legal evidence, is in accordance with Title 29, Section 532 of the Delaware Code.

Johns A. Mattern, Acting State Archivist and Records Administrator

CULTURAL RESOURCE SURVEY LOCUS IDENTIFICATION FORM

DELAWARE BUREAU OF ARCHAEOLOGY AND HISTORIC PRESERVATION HALL OF RECORDS DOVER, DELAWARE 19901 (302) 678-5314



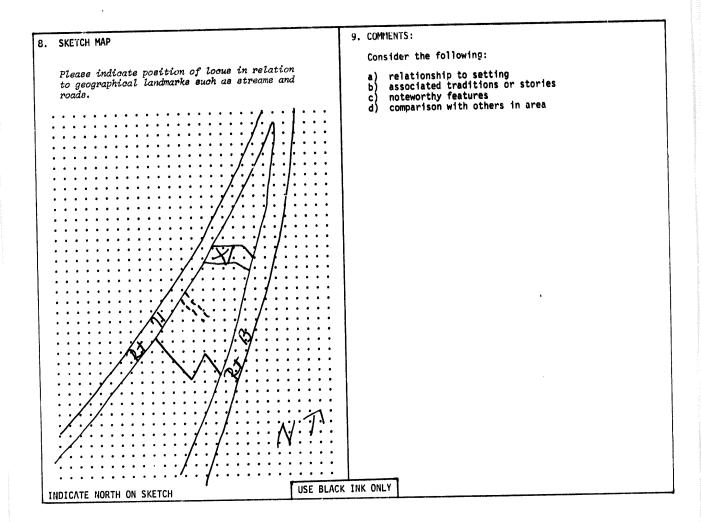
FORM CRS-3

FOR OFFICE USE ONLY

CRS # N-508e
Quad ST GEORGES
SPO map # OR- 09-32
Hundred DOCUMENT 20-06/78/04/7

	d
	NAME OF LOCUS:
2.	STREET LOCATION: 932 Red Lion Rd (R+.71)
3.	OWNER'S NAME: Gilbert E. Lews + wife TEL. # 834-1967
	ADDRESS: (932 RED CION ED)(2+71)
4.	TYPE OF LOCUS: a) structure b) district c) archaeological site
	d) other
5.	SURROUNDINGS OF LOCUS: (check more than one if necessary)
	a) fallow field b) cultivated field c) woodland
	d) scattered buildings 🗸 e) densely built up f) other
6.	THREATS TO LOCUS: (check more than one if necessary)
	a) none known b) zoning c) roads d) developers
	e) deterioration f) other
7.	REPRESENTATION ON OTHER SURVEYS:
	TITLE:#
	TITLE:#
	TITLE:
8.	YOUR NAME: Sandy Mairel TEL. # 737-04/3
	YOUR ADDRESS: 33 Wenark Dr. Apt. 47 Newark, De
	ORGANIZATION (if any) NCC Peanning Dept. DATE: 1-19-79

USE BLACK INK ONLY



CULTURAL RESOURCE SURVEY STRUCTURAL DATA FORM

DELAWARE BUREAU OF ARCHAEOLOGY AND HISTORIC PRESERVATION HALL OF RECORDS DOVER, DELAWARE (302) 678-5314



FOR OFFICE USE ONLY

SKETCH PLAN TERM

CRS # Quad SPO map # Hundred DOCUMENT N-5086 St. Georges OB - 09-32 New CHS-fie 20-06/18/04/6

1.	ADDRESS OF STRUCTURE: 932 Red Lion Rd	(Rte	71)	"STOCKTON"
2.	DESCRIBE THE STRUCTURE AS COMPLETELY AS POSSIBLE:			
	a) Overall shape			

- stories & bays 4 wings
- b) Structural system
- c) Foundation
 materials cernent
 basement
- d) Exterior walls
 materials Clapboard
 color(s) white
- e) Roof
 shape GABLE, SHED ROOF DOMMER, COMPOSITION SHINCLES, EXPOSED PAFTER
 cornice
 BRACKETS
 dormers
 chimney location(s) central Interior chimney
- f) Windows
 spacing 3/1, 4 pane casement, 3 pane window, a/1,
 trim casements with decirating sills
 shutters

- g) Door
 spacing 2 9 paned glass wooden Doors, I one paned glass
 type
 trim
 wooden Door
- h) Porches
 location(s) wooden Porch 2/3 enclosed, square columns
 materials supports
 trim
- i) Interior details (if accessible)

USE BLACK INK ONLY

3.	CONDITION:	good	deteriorated			
	remarks:					
4.	INTEGRITY: a)	original site	b) moved			
	c)	if moved, when and	from where			
	d)	list major alterati	ons and dates (if known)			
5.	DATE OF INITIAL	CONSTRUCTION:				
6.						
			High do your Company and the C			
7.	RELATED OUTBUIL	LDINGS:	No. 4 MATERIA DE LO COLO LA CARRESTA DE LA SERVICIO LA LA SERVICIO DE LA COLO DEL COLO DE LA COLO DEL COLO DE LA COLO DE LA COLO DEL C			
	a) barn	b) carriage hous	e c) garage d) privy			
	e) shed	(f) greenhouse	g) shop h) gardens			
	1) icehouse j) springhouse k) other describe: I woose sike shiplap, flat roof, woosed rafkers					
	· · · · · · · · · · · · · · · · · · ·					
	composi	thon shingus				
8.		S THE ORIGINAL AND SU ITH HISTORIC EVENTS O	BSEQUENT USES OF THE STRUCTURE. NOTE ANY R PERSONS:			
9.	PRIMARY REFEREN	NCES: (include locat	ion of reference)			
10.	SURVEYOR: 4	thn Evans + S	Dandy Maue DATE OF FORM: 1/19/79			
		USE BLA	CK INK ONLY			

CULTURAL RESOURCE SURVEY STRUCTURAL DATA FORM

DELAWARE BUREAU OF ARCHAEOLOGY AND HISTORIC PRESERVATION HALL OF RECORDS DOVER. DELAWARE 19901 (302) 736 - 5685



Form CRS-1

FOR OFFICE USE ONLY

CRS #
Quad
SPO map
Hundred
DOCUMENT

N-5086 Saint Georges 08-09-32 New Castle 20-06/78/08/14

	ER. DELAWARE 19901 1 736 - 5685		2012	DOCUMENT	20-06/78/08/14
. ADD	RESS OF STRUCTURE :	932 Red Lion R	oad		anggereite starreigne ig — 15 m der regener september ingeneraring der
. DES	CRIBE THE STRUCTURE AS	COMPLETELY AS F	OSSIBLE:		
a)	Overall shape stories bays wings		•		
b)	Structural system		•		
c)	Foundation materials basement		:	SKETC	H PLAN
d)	Exterior walls materials color(s)		итетор:	C RESOURCE	DEMOLISHED
e)	Roof shape; materials cornice dormers chimney location(s)		HISTORI	O REDOUNCE	
f)	Windows spacing type trim shutters				
g)	Door spacing type trim				
h)	Porches location(s) materials supports trim				
+)	Interior details (if	accessible)			

USE BLACK INK ONLY

	. W. Company L.
3. CONDITION:	good deteriorated
4. INTEGRITY: a) original site b) moved
C) if moved, when and from where
C) list major alterations and dates (if known)
5. DATE OF INIT	AL CONSTRUCTION:
6. ARCHITECT/BU	LDER:
7. RELATED OUTBU	VILDINGS:
a) barn	b) carriage house c) garage d) privy
e) shed	f) greenhouse g) shop h) gardens
describe	ouse j) springhouse k) other
8. BRIEFLY DISC ASSOCIATIONS	USS THE ORIGINAL AND SUBSEQUENT USES OF THE STRUCTURE. NOTE ANY WITH HISTORIC EVENTS OR PERSONS:
9. Primary Re	ferences: (include location of reference).
10. Surveyor:	Carol A. Benenson/Mark A. Bower Date of Form: May 1987 KKFS Inc. USE BLACK INK ONLY