DELAWARE STATE HISTORIC PRESERVATION OFFICE 15 THE GREEN, DOVER, DE 19901

CULTURAL RESOURCE SURVEY SURVEY UPDATE FORM

CRS#	N05249	

1.	HISTORIC NAME/FUNCTION: M	s. Bryan H	ouse							
2.	ADDRESS/LOCATION: Lorewood	Grove Rd	(Rd. 412	2), west	of Dup	oont Hig	hway			
3.	CURRENT CONDITION: excelle	nt 🗌	good		fair		poor		demolished	\boxtimes
4.	INTEGRITY: The dwelling and rela	ed outbuil	dings h	ave be	en den	nolishe	d.			
5.	SETTING INTEGRITY: State Route new storage facility stands near th									and a
6. l	FORMS ADDED (give number of form	ns complet	ted for e	ach):						
	#: Form:		List p	roperty	types	:				
	0 CRS 2 Main Building Form		N/A							
	0 CRS 3 Secondary Building I	orm	N/A							
	0 CRS 4 Archaeological Site F		N/A							
	0 CRS 5 Structure (Building-L		N/A							
	0 CRS 6 Structure (Land Feat	ure) Form	N/A							
	0 CRS 7 Object Form		N/A							
	0 CRS 8 Landscape Elements	Form	N/A							
	1 CRS 9 Map Form		N/A							
	0 CRS 14 Potential District Fo	rm	N/A							
7.	SURVEYOR INFORMATION:									
	Surveyor name:	Patti Kuh	nn/Sarah	n Groes	beck					
	Principal Investigator name:	Patti Kuh	n							
	Principal Investigator signature:									
	Organization:	The Loui	s Berge	r Grou	р			Date	e: <u>June 2012</u>	
									4	^

doc # 20-01-00-05-02 USE BLACK INK ONLY CRS-10

evaluation assessment Administration as part of Federal Aid NH-N067(26	ng evaluated or reassessed for its National Register eligibility or listing status. This is triggered by the federal undertaking initiated by DelDOT and the Federal Highway of the SR 1 Roth Bridge to Interstate 95, Capacity Improvement Project (T200511001)). Further referenced information on this property as well as other in the vicinity, itectural Evaluation entitled, "Architectural Survey Report, SR 1 Widening, New e."
. STATE HISTORIC CONT lan(s)):	EXT FRAMEWORK (check all appropriate boxes; refer to state management
a) Time period(s)	 □ Pre-European Contact □ Paleo-Indian □ Archaic □ Woodland I □ Woodland II
	1600-1750∀ Contact Period (Native American) 1630-1730∀ Exploration and Frontier Settlement 1730-1770∀ Intensified and Durable Occupation 1770-1830∀ Early Industrialization 1830-1880∀ Industrialization and Early Urbanization 1880-1940∀ Urbanization and Early Suburbanization 1940-1960∀ Suburbanization and Early Ex-urbanization
b) Geographical zone	 □ Piedmont □ Upper Peninsula □ Lower Peninsula/Cypress Swamp □ Coastal □ Urban (City of Wilmington)
c) Historic period them	e(s)
	Agriculture

8. OTHER NOTES OR OBSERVATIONS:

CRS# N05249

DELAWARE STATE HISTORIC PRESERVATION OFFICE 15 THE GREEN, DOVER, DE 19901

CULTURAL RESOURCE SURVEY MAP FORM

CRS# N05249	9
-------------	---

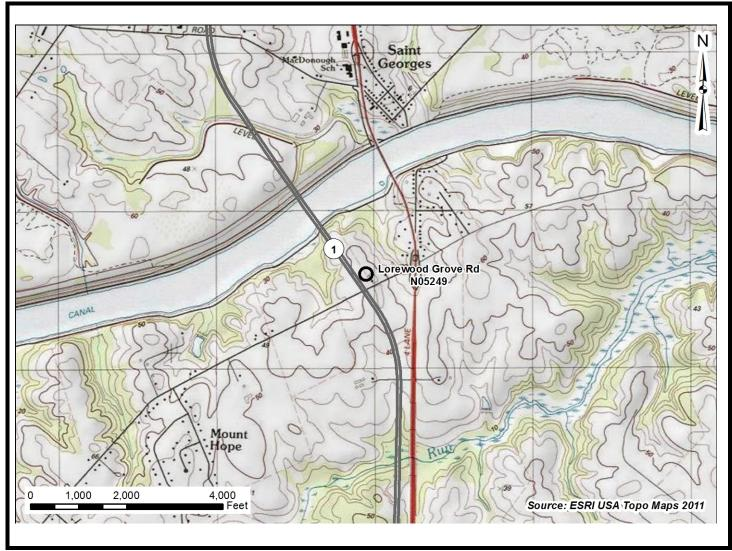
1.	ADDRESS/LOCATION:	Lorewood Grove Rd (Rd. 412), west of Dupont Highway
2	NOT FOR BURLICATION	

3. LOCATION MAP:


Indicate position of resource in relation to geographical landmarks such as streams and crossroads.

(attach section of USGS quad map with location marked or draw location map)

INDICATE NORTH ON SKETCH



INDICATE NORTH ON PLAN



5. 1964 HISTORIC AERIAL:

INDICATE NORTH ON PLAN



BEGIN MRS.BRYAN HSE (BEERS)

Use black ink and completely fill each box. Entries above the ruled line will appear on fiche labels.

CRS N-5249.



DIVISION OF HALL OF RECORDS • DOVER • 19901
HISTORICAL & CULTURAL AFFAIRS
FICHE TITLE FRAME

Date ordered:

Camera:

Date filmed:

Operator's Signature:

The images on this microfiche are unaltered photocopies of the material contained in the survey files, Bureau of Archaeology and Historic Preservation-

Inventory



STATE OF DELAWARE DEPARTMENT OF STATE DIVISION OF HISTORICAL AND CULTURAL AFFAIRS BUREAU OF ARCHIVES AND RECORDS MANAGEMENT HALL OF RECORDS DOVER, DELAWARE 19901

I hereby certify that the records herein reproduced as microfilm or micro-copies are true and exact copies of the original records and that the said microfilms have the same validity as the original records. The authority for photographic reproduction of records and the provision for their admissibility as legal evidence, is in accordance with Title 29, Section 532 of the Delaware Code.

John W. J. Joseph State Archivist and Records Administrator

CULTURAL RESOURCE SURVEY LOCUS IDENTIFICATION FORM

DELAWARE BUREAU OF ARCHAEOLOGY AND HISTORIC PRESERVATION HALL OF RECORDS DOVER, DELAWARE 19901 (302) 736 - 5685



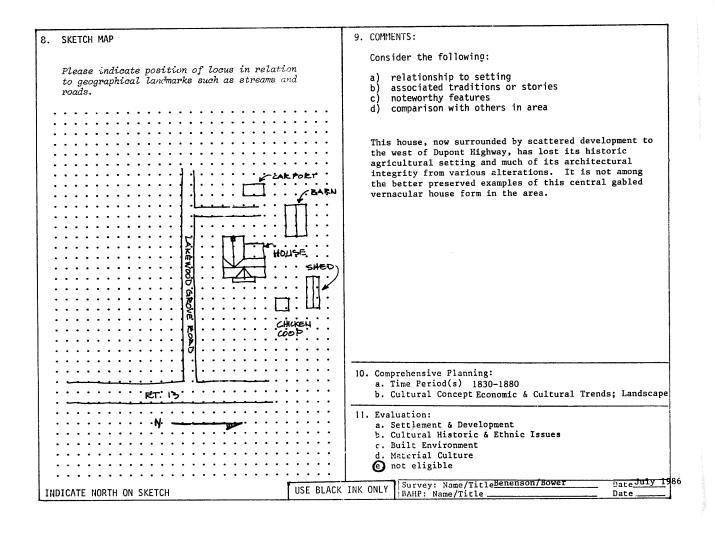
FORM CRS-3

FOR OFFICE USE ONLY

CRS # N-5249
Quad St. Georges
SPO map # 08-09-31
Hundred DOCUMENT St. Georges
20-06/78/04/7

1.	NAME OF LUCUS: Mrs Bryan HSE (BEERS)	
2.	STREET LOCATION: Lorewood Grove Road (Rd. 412), west of	Dupont Highway
3.	OWNER'S NAME:	TEL. #
	ADDRESS:	
4.	TYPE OF LOCUS: a) structure b) district c)	archaeological site
	d) other <u>dwelling complex</u>	
5.	SURROUNDINGS OF LOCUS: (check more than one if necessa	ry)
	a) fallow field b) cultivated field \underline{x} c)	woodland <u>x</u>
	d) scattered buildings $\underline{\hspace{1cm} \hspace{1cm} \chi \hspace{1cm}}$ e) densely built up	f) other
6.	THREATS TO LOCUS: (check more than one if necessary)	
	a) none known <u>x</u> b) zoning c) roads	d) developers
	e) deterioration f) other	
7.	REPRESENTATION ON OTHER SURVEYS:	
	TITLE:	##
	TITLE:	#
	TITLE:	#
8.	YOUR NAME: Carol A. Benenson/ Mark A. Bower	TEL. # <u>215-561-1050</u>
	YOUR ADDRESS: 1316 Arch Street, Philadelphia, PA 19107	
	ORGANIZATION (if any) KKFS, Inc.	DATE: July 1986

USE BLACK INK ONLY



CULTURAL RESOURCE SURVEY STRUCTURAL DATA FORM

DELAWARE BUREAU OF ARCHAEOLOGY AND HISTORIC PRESERVATION HALL OF RECORDS DOVER DELAWARE 19901 (302) 736 - 5685



Form CRS-1 FOR OFFICE USE ONLY

CRS # N-5249 Quad St. Georges SPO map # 08-09-31 Hundred St. Georges 20-06/78/03/14 DOCUMENT

SKETCH PLAN

- 1. ADDRESS OF STRUCTURE : Lorewood Grove Road (Rd. 412), west of Dupont Highway
- 2. DESCRIBE THE STRUCTURE AS COMPLETELY AS POSSIBLE:
 - a) Overall shape stories $2\frac{1}{2}$ bays wings

rear wing, rear addition

- b) Structural system frame
- c) Foundation materials stone basement partial
- d) Exterior walls materials asbestos shingles color(s) tan, white trim
- e) Roof shape; materials gabled w/ central cross gable; corrugated standing seam metal cornice wood soffit, trim removed, aluminum downspouts replacing trim; rear gable has scalloped bargeboard chimney location(s) exterior side (west) and rear
- f) Windows spacing regular 2/2 d.h., storms; 6/6 d.h. on east side; 1st floor 20th century window alterations type trim shutters
- g) Door spacing central type modern single leaf trim modern
- h) Porches location(s) central, main facade; enclosed porch in rear ell materials supports round metal posts trim only on front fascia
- i) Interior details (if accessible)

USE BLACK INK ONLY

	•	
3.	CONDITION:	good x deteriorated
	remarks: _	
4.	INTEGRITY: a)	original site <u>x</u> b) moved
	c)	if moved, when and from where
	d)	list major alterations and dates (if known) <u>new exterior chimney</u> , asbestos shingling, porch replaced, 20th century window alterations <u>on east facade</u>
5.	DATE OF INITIAL	CONSTRUCTION: c. 1860
6.	ARCHITECT/BUILD	ER:
7.	RELATED OUTBUIL	DINGS:
	a) barn _	x b) carriage house c) garage d) privy
	e) shed	x f) greenhouse g) shop h) gardens
	i) icehous	e j) springhouse k) other <u>chicken coop</u>
	describe:	barn - 20th century, concrete foundation, vertical board siding,
8.	shed = 200 metal roo chicken co BRIEFLY DISCUSS	I metal gabled roof, central passage, side stalls th century, concrete foundation, vertical board siding, corrugated of the corrugated metal the corrugated metal THE ORIGINAL AND SUBSEQUENT USES OF THE STRUCTURE. NOTE ANY THE HISTORIC EVENTS OR PERSONS:
	was owned by M. current owner,	farmhouse which appears to have been built in the mid-19th century, Bryan from at least the 1860s to the 1890s. According to the this house served as an early stage coach stop. The survival of ding underneath this one would require more indepth investigation.
,	Baist, G. Willi	rences: (include location of reference). am. Atlas of the State of Delaware. Philadelphia: 1893. Atlas of the State of Delaware. Philadelphia: 1868.
1	.0. Surveyor:	Benenson/Bower - KKFS, Inc. Date of Form: July 1986 USE BLACK INK ONLY

i