		DELAWARE STATE HISTORIC PRESERVATION OFFICE 15 THE GREEN, DOVER, DE 19901				
		PROPERTY IDENTIFICATION FORM		CRS # SPO Map Hundred Quad Other	N08820 08-09-32 Newcastle St. Georges Parcel 1004900074	
1.	HISTORI	C NAME/FUNCTION: Wa	agner Property			
2.	ADDRES	S/LOCATION: 1042 S Du	upont Highway, New (Castle, Delaware	, 19702	
3.	TOWN/N	EAREST TOWN: Bear				vicinity?
4.	MAIN TY	PE OF RESOURCE:	building ⊠ landscape □	structure district	site	□ object □
5.	MAIN FU	JNCTION OF PROPERTY:	Dwelling			
6.	PROJEC SR 1 Wid	T TITLE/ REASON FOR SU dening	RVEY (if applicable):			

7. ADDITIONAL FORMS USED:

#:	Form:	List property types:
2	CRS 2 Main Building Form	1940 Dwelling, 1956 Dwelling
2	CRS 3 Secondary Building Form	Barn, Concrete Block Structure, Garage
0	CRS 4 Archaeological Site Form	N/A
0	CRS 5 Structure (Building-Like) Form	N/A
0	CRS 6 Structure (Land Feature) Form	N/A
0	CRS 7 Object Form	N/A
0	CRS 8 Landscape Elements Form	N/A
1	CRS 9 Map Form	N/A
0	CRS 14 Potential District Form	N/A

8. SURVEYOR INFORMATION:

Surveyor name: Patti Kuhn/Sarah Groesbeck Principal Investigator name: Patti Kuhn Fattifun Principal Investigator signature: **Organization:** The Louis Berger Group Date: June 2012

9. OTHER NOTES OR OBSERVATIONS:

The property is also being evaluated or reassessed for its National Register eligibility or listing status. This evaluation assessment is triggered by the federal undertaking initiated by DelDOT and the Federal Highway Administration as part of the SR 1 Roth Bridge to Interstate 95, Capacity Improvement Project (T200511001; Federal Aid NH-N067(26)). Further referenced information on this property as well as other in the vicinity, can be seen in the Architectural Evaluation entitled, "Architectural Survey Report, SR 1 Widening, New Castle County, Delaware."

10. STATE HISTORIC CONTEXT FRAMEWORK (check all appropriate boxes; refer to state management plan(s)):

a)	Time period(s)	 Pre-European Con Paleo-Indian Archaic Woodland I Woodland II 	act
		1600-1750∀ Contact Period (1630-1730∀ Exploration and 1730-1770∀ Intensified and I 1770-1830∀ Early Industrialis 1830-1880∀ Industrialization 1880-1940∀ Urbanization an 1940-1960∀ Suburbanization	Frontier Settlement Durable Occupation zation and Early Urbanization d Early Suburbanization
b)	Geographical zone	Coastal	sula sula/Cypress Swamp of Wilmington)
c)	Historic period theme	e(s)	
		Agriculture Forestry Trapping/Hunting Mining/Quarrying Fishing/Oystering Manufacturing Retailing/Wholesaling Finance Professional Services	 Transportation and Communication Settlement Patterns and Demographic Changes Architecture, Engineering and Decorative Arts Government Religion Education Community Organizations Occupational Organizations Major Families, Individuals and Events

	DELAWARE STATE HISTORIC PRESERVATION OFFICE 15 THE GREEN, DOVER, DE 19901				
1	CULTURAL RESOURCE SURVEY CRS # N08820.001				
1.	ADDRESS/LOCATION: 1042 S Dupont Highway, New Castle, Delaware 19702				
2.	FUNCTION(S): historic single-family dwelling current vacant				
3.	YEAR BUILT: <u>1956</u> CIRCA?: ARCHITECT/BUILDER: <u>Jacob Wagner</u>				
4.	STYLE OR FLOOR PLAN: Two-Story Massed				
5.	INTEGRITY: original site 🛛 moved 🗌				
	if moved, from whereother location's CRS #yearN/AN/AN/A				
	N/A N/A N/A				
	list major alterations and additions with years (if known) year				
	a. N/A N/A b. N/A N/A				
6.	CURRENT CONDITION: excellent good fair poor				
7.	DESCRIPTION: (Describe the resource as completely as possible. Use N/A for not applicable; leave no blanks.)				
	a. Overall shape: Square with S & E wings Stories: 2 Additions: N/A				
	b Structural system (if known): masonry and frame				
	c. Foundation: materials: concrete basement: full 🛛 partial 🗌 not visible 🗌 no basement 🗌				
	 Exterior walls (original if visible& any subsequent coverings): stone 1st story w/ sided shed roof wing on E elevation, Wood siding 2nd story 				
	e. Roof: shape: Hipped materials: Asphalt Shingles cornice: boxed dormers: N/A chimney: location(s): Exterior, end brick on S elevation				
8.	DESCRIPTION OF ELEVATIONS:				
	 a. Facade: Direction: West Bays Bays Windows fenestration N &S ends, 1st story, 3 bays second story w/ smaller center window type 6/1 double-hung paired wood sash with center single window on 2nd story, one of 1st story N opening windows missing trim N/A shutters N/A 				

Facade (cont'd)

3)	Door(s)	1
	location	center (door opening on W elevation of porch has been boarded over)
	type	single-leaf 6-panel wood w/ wood storm door
	trim	stone door sill
4)	Porch(es)	gable front arched with column supports and brick deck

- Side: Direction: South b. 2
 - Bays 1)
 - 2) Windows 1 fenestration E end of hipped roof wing triple 6/1 double-hung wood sash type trim N/A N/A shutters 3) 1 Door(s)
 - location shed roof wing of E elevation single-leaf wood with six lights upper type trim N/A
 - 4) Porch(es) hipped roof wing w/ porch on W end with brick supports, poured concrete deck
- Side: Direction: North c.
 - 1) Bays 2
 - 2) Windows 4
 - fenestration regular, two window bays on each story 6/1 double-hung single and paired type
 - trim N/A
 - shutters N/A
 - Door(s) N/A location N/A
 - type N/A
 - trim N/A
 - 4) Porch(es) N/A
- d. **Rear: Direction: East**

3)

- Bays 1) 7
- 2) 3 Windows

fenestration 1st story - single opening on S hipped roof wing, paired on E shed roof wing, 2 windows on main block; 2nd story - 3 window bays with center window smaller

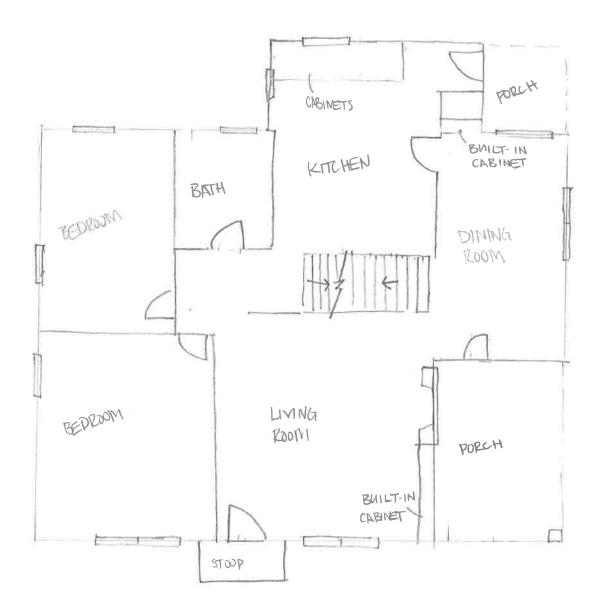
6/1 double hung single and paired wood sash type

	trim	N/A
	shutters	N/A
3)	Door(s)	N/A
	location	N/A
	type	N/A
	trim	N/A
4)	Porch(es)	N/A

- 9. INTERIOR: built-in cabinets in dining room and living room, fireplace in living room. House has retained almost all original hardware, floors, trim, cabinets, etc.
- LANDSCAPING: The clearing in which house sits is surrounded by mature trees. A low concrete retaining 10. wall/sill defines the yard and runs along unpaved drive.
- 11. OTHER COMMENTS: N/A

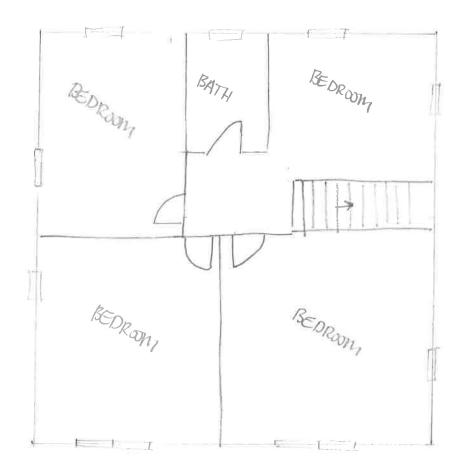
```
1956 DWELLING
```

FIRST FLOOR



1042 S DUPONT HIGHWAY 1956 DWELLING SECOND FLOOR

¥,



		DELAWARE STATE HISTORIC PRESERVATION OF 15 THE GREEN, DOVER, DE	-				
		CULTURAL RESOURCE SURVEYCRS #N08820.002MAIN BUILDING FORM					
N							
1.	ADD	RESS/LOCATION: 1042 S Dupont Highway, New Castle, Delaware 19702					
2.	FUN	CTION(S): historic single-family dwelling current vacant					
3.	YEAF	R BUILT: <u>1940</u> CIRCA?: ARCHITECT/BUILDER: <u>Jacob Wagner</u>					
4.	STYI	LE OR FLOOR PLAN: Minimal Traditional					
5.	INTE	GRITY: original site 🛛 moved 🗌					
	<u>if mo</u> N/A		<u>year</u> N/A				
	N/A		N/A				
	list n	najor alterations and additions with years (if known)	year				
	<u>a.</u> N b. N		N/A N/A				
6.		RENT CONDITION: excellent 🗌 good 🗌 fair 🖾 poor 🗌					
o. 7.	DES	CRIPTION: (Describe the resource as completely as possible. Use N/A for not applicable; leave n	0				
		olanks.)					
		 a. Overall shape: Rectangle w/ shed roof lean-to E Stories: 1.5 Additions: N/A 					
	b	Structural system (if known): Balloon Frame					
	-	Foundation: materials: Concrete block basement: full 🛛 partial 🗌 not visible 🗌 no basement 🗌					
	d.	Exterior walls (original if visible& any subsequent coverings): Wood Shingle					
		Roof: shape: Gable materials: Asphalt Shingles cornice: Open					
		dormers: N/A chimney: location(s): Interior, east slope, concrete with terracotta chimney pot					
8.	DES	CRIPTION OF ELEVATIONS:					
	a.	Facade: Direction: West 1) Bays 3 2) Windows 2					
		fenestration north and south ends of elevation					
		type 1/1 double-hung wood sash trim N/A					
		shutters N/A					

Facade (cont'd)

3)	Door(s)	1
	location	center
	type	single-leaf wood with lower panel and 12 glazed lights
	trim	N/A
4)	Porch(es)	arched gable front roof with eave braces

- Side: Direction: South b. 2
 - Bays 1)
 - 2 2) Windows

fenestration single window to W and paired to E, one window in half story 1/1 double-hung wood sash type trim N/A N/A shutters

- 3) Door(s) 2 location E end of elevation on basement level, and on lean-to basement - single-leaf flush wood plank; single-leaf wood panel with 4-lights type trim N/A N/A 4) Porch(es)
- Side: Direction: East C.
 - 1) Bays
 - 2 2) Windows 2
 - fenestration either side of shed roof lean-to 1/1 double-hung wood sash type trim N/A N/A shutters 3) Door(s) N/A
 - location N/A N/A type trim N/A
 - 4) Porch(es) N/A
- d. **Rear: Direction: North**
 - 1) Rave 2

·)	Days	5
2)	Windows	3
	fenestratio	on E end of main block and half story, W end of lean-to
	type	1/1 double-hung wood sash and one-light wood sash
	trim	N/A
	shutters	N/A
3)	Door(s)	1
-	location	W end of elevation
	type	single-leaf wood with glazed upper half
	trim	N/A
4)	Porch(es)	shed roof with wood post supports and asphalt shingle roof

- 9. **INTERIOR:** not accessible
- 10. LANDSCAPING: The clearing around the house is surrounded by mature trees. A flower bed is located west of the house.
- 11. OTHER COMMENTS: N/A



DELAWARE STATE HISTORIC PRESERVATION OFFICE 15 THE GREEN, DOVER, DE 19901

CULTURAL RESOURCE SURVEY
SECONDARY BUILDING FORM

CRS # N08820.003

1.	ADDRESS/LOCATION: 1042 S Dupont Highway, Newark, Delware 19720	
2.	FUNCTION(S): historic <u>barn</u> current <u>vacant</u>	
3.	YEAR BUILT: <u>1940</u> CIRCA?: 🛛 ARCHITECT/BUILDER: <u>Jacob Wagner</u>	
4.	STYLE/FLOOR PLAN: Saltbox Roof Barn	
5.	INTEGRITY: original site 🖂 moved 🗌	
	if moved, from where original location's CRS #	<u>year</u> N/A
	N/A N/A	N/A
	list major alterations and additions with years (if known)	<u>year</u>
	a. N/A	N/A
	b. N/A	N/A
6.	CURRENT CONDITION: excellent good fair	poor 🖂
7.	DESCRIPTION:	
	a. Structural system balloon frame	
	b. Number of stories 2	
	c. Wall coverings board and batten and concrete block	
	d. Foundation concrete	
	e. Roof structural system saltbox coverings asphalt shingles openings N/A	
8.	DESCRIPTION OF ELEVATIONS:	
	 a. Facade: direction: South 1) bays: not completely visible 2) windows: ribbon window with at least 5 6-light wood sash windows 1st story, at least 5 b second story 3) door(s): large opening on E end of elevation 	ays

4) other: N/A

- b. Side: direction: West
 - 1) bays: not visible
 - 2) windows: not visible
 - 3) door(s): not visible
 - 4) other: N/A
- c. Side: direction: East
 - 1) bays: 0
 - 2) windows: 0
 - 3) door(s): 0
 - 4) other: N/A
- d. Rear: direction: North
 - 1) bays: not visible
 - 2) windows: not visible
 - 3) door(s): not visible
 - 4) other: N/A
- 9. INTERIOR (if accessible):

a) Floor plan The owner indicated that 1st story had been used to house cows and the 2nd story for chickens. The 2nd floor joists were partially collapsed and the building was unsafe to enter.

b) Partition/walls Not Accessible

c) Finishes Not Accessible

d) Furnishings/machinery N/A



DELAWARE STATE HISTORIC PRESERVATION OFFICE 15 THE GREEN, DOVER, DE 19901

CULTURAL RESOURCE SURVEY SECONDARY BUILDING FORM CRS # N08820.004

1.	ADDRESS/LOCATION: _ 1042 S Dupont Highway, Newark, Delware 19720	
2.	FUNCTION(S): historic garage current vacant	
3.	YEAR BUILT: CIRCA?: 🖂 ARCHITECT/BUILDER: Jacob Wagner	
4.	STYLE/FLOOR PLAN: rectangle	
5.	INTEGRITY: original site 🖂 moved 🗌	
	if moved, from whereoriginal location's CRS #N/AN/A	<u>year</u> 0
	N/A N/A	0
	list major alterations and additions with years (if known)	
	a. N & W shed roof additions	<u>year</u>
	b. N/A	NI/A
	D. N/A	N/A
6.	CURRENT CONDITION: excellent good A fair	poor
7.	DESCRIPTION:	
	a. Structural system concrete block	
	b. Number of stories 1	
	c. Wall coverings concrete block	
	d. Foundation concrete block	
	e. Roof structural system hippedt coverings asphalt shingles openings N/A	
8.	DESCRIPTION OF ELEVATIONS:	
	 a. Facade: direction: South 1) bays: 2 2) windows: 0 	
	3) door(s): 2 roll-up garage doors with replacement metal doors	
	4) other: N/A	

b. Side: direction: West

- 1) bays: 2
- 2) windows: 2 window openings have been boarded over
- 3) door(s): 0
- 4) other: shed roof open-sided with metal roof and wood post supports
- c. Side: direction: East
 - 1) bays: not visible
 - 2) windows: not visible
 - 3) door(s): not visible
 - 4) other: not visible
- d. Rear: direction: N
 - 1) bays: 2
 - 2) windows: 2 window openings have been boarded over
 - 3) door(s): 0
 - 4) other: shed roof open-sided with metal roof and wood post supports

9. INTERIOR (if accessible):

- a) Floor plan not accessible
- b) Partition/walls not accessible
- c) Finishes not accessible
- d) Furnishings/machinery not accessible



DELAWARE STATE HISTORIC PRESERVATION OFFICE 15 THE GREEN, DOVER, DE 19901

CULTURAL RESOURCE SURVEY
SECONDARY BUILDING FORM

CRS # N08820.005

1.	ADDRESS/LOCATION: 1042 S Dupont Highway, Newark, Delware 19720	
2.	FUNCTION(S): historic outbuilding current vacant	
3.	YEAR BUILT: <u>1940</u> CIRCA?: 🛛 ARCHITECT/BUILDER:	
4.	STYLE/FLOOR PLAN: square	
5.	INTEGRITY: original site	
	if moved, from where original location's CRS #	<u># year</u> N/A
	N/A N/A	N/A
	list major alterations and additions with years (if known) a. N/A	<u>year</u> N/A
	b. N/A	N/A
6.	CURRENT CONDITION: excellent good fair fair	poor 🖂
7.	DESCRIPTION:	
	a. Structural system concrete block	
	b. Number of stories 1	
	c. Wall coverings concrete block	
	d. Foundation concrete block	
	e. Roof	
	structural system flat coverings not visible openings not visible	
8.	DESCRIPTION OF ELEVATIONS:	
	a. Facade: direction: South	
	 bays: 1 windows: not visible 	
	3) door(s): not visible	
	4) other: not visible	

- b. Side: direction: West
 - 1) bays: 1
 - 2) windows: 0
 - 3) door(s): 0
 - 4) other: N/A
- c. Side: direction: East
 - 1) bays: 1
 - 2) windows: not visible
 - 3) door(s): not visible
 - 4) other: not visible
- d. Rear: direction: South
 - 1) bays: 1
 - 2) windows: not Visible
 - 3) door(s): not Visible
 - 4) other: not visible
- 9. INTERIOR (if accessible):
 - a) Floor plan not accessible
 - b) Partition/walls not accessible
 - c) Finishes not accessible
 - d) Furnishings/machinery not accessible

DELAWARE STATE HISTORIC PRESERVATION OFFICE 15 THE GREEN, DOVER, DE 19901

CULTURAL RESOURCE SURVEY

CRS # N08820

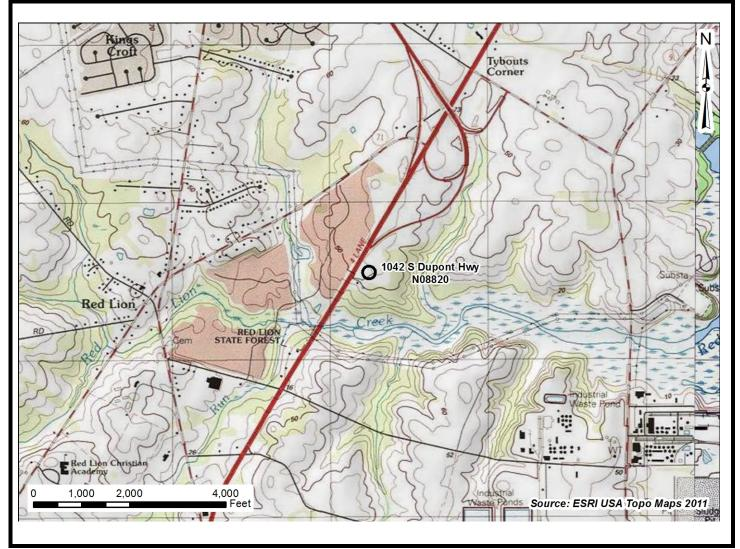
MAP FORM

- 1. ADDRESS/LOCATION: 1042 S Dupont Highway, New Castle, Delaware, 19702
- 2. NOT FOR PUBLICATION reason:
- 3. LOCATION MAP:

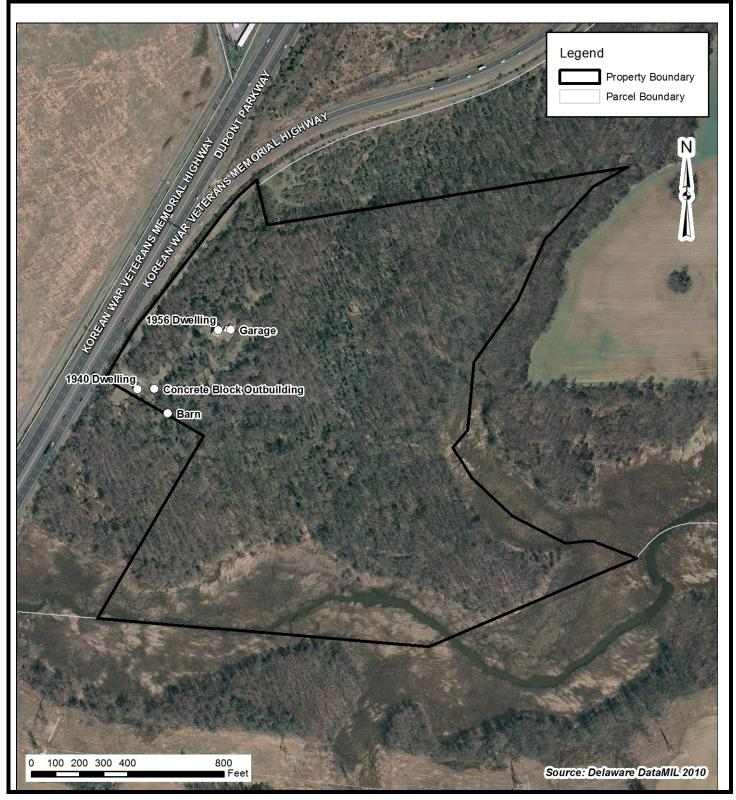
Indicate position of resource in relation to geographical landmarks such as streams and crossroads.

(attach section of USGS quad map with location marked or draw location map)

INDICATE NORTH ON SKETCH



INDICATE NORTH ON PLAN



DELAWARE STATE HISTORIC PRESERVATION OFFICE

PHOTOGRAPHIC INVENTORY

CRS #	N08820	Date	5/22/2012	Photo Roll #	n/a	Surveyor	S Groesbeck &
							P Kuhn

Description Façade (west elevation) and south elevation of 1940 dwelling (.002) looking northeast; Northeast corner of 1940 dwelling (.002) looking southwest

Negative location (if other than SHPO)



DELAWARE STATE HISTORIC PRESERVATION OFFICE

PHOTOGRAPHIC INVENTORY

CRS #	N08820	Date	5/22/2012	Photo Roll #	n/a	Surveyor	S Groesbeck &
						2	P Kuhn

Description Northwest corner of concrete block outbuilding (.005) looking southeast; East elevation of barn (.003) looking west

Negative location (if other than SHPO)



DELAWARE STATE HISTORIC PRESERVATION OFFICE

PHOTOGRAPHIC INVENTORY

CRS #	N08820	Date	5/22/2012	Photo Roll #	n/a	Surveyor	S Groesbeck & P Kuhn
Descript	ion Façade (sou	west					

Negative location (if other than SHPO)



CRS #	N08820	Date	5/22/2012	Photo Roll #	n/a	Surveyor	S Groesbeck & P Kuhn

Description Interior of barn (.003) looking west; Façade (west elevation) and south elevation of 1956 dwelling (.001) looking northeast

Negative location (if other than SHPO)

Attach contact print(s):





doc # 20-06-01-05-12

CRS-13

CRS #	N08820	Date	5/22/2012	Photo Roll #	n/a	Surveyor	S Groesbeck & P Kuhn	
-------	--------	------	-----------	--------------	-----	----------	-------------------------	--

Description Southeast corner of 1956 dwelling (.001) looking northwest; Northeast corner of 1956 dwelling (.001) looking southwest

Negative location (if other than SHPO)

Attach contact print(s):





CRS-13

CRS #	N08820	Date	5/22/2012	Photo Roll #	n/a	Surveyor	S Groesbeck & P Kuhn			
Description Kitchen Interior of dwelling (.001); Interior stairs of 1956 dwelling (.001)										
Negativ	Negative location (if other than SHPO)									

Attach contact print(s):





doc # 20-06-01-05-12

crs-13

CRS #	N08820	Date	5/22/2012	Photo Roll #	n/a	Surveyor	S Groesbeck & P Kuhn
Decembra	ing F inandana an	-I I I			-h Illin av ()		

Description Fireplace and built-in cabinets, Interior of 1956 dwelling (.001); Bedroom, Interior of 1956 dwelling (.001)

Negative location (if other than SHPO)

Attach contact print(s):





CRS-13

CRS #	N08820	Date	5/22/2012	Photo Roll #	n/a	Surveyor	S Groesbeck & P Kuhn	

Description Façade (south elevation) and west elevation of garage (.004) looking northeast; Northwest corner of garage (.004) looking southeast

Negative location (if other than SHPO)



