

Milford Area

TOULEVAN TOULEVAN

Georgetown Area

Public Workshop Milford Area

June 9, 2004



Millsboro-South Area



Displays

Workshop

Public Workshop

- Welcome / Workshop Purpose / Community Involvement
- **Study Background**
- Study Schedules / Study Process / Agency Coordination
- **Study Areas Purpose and Need / Range of Alternatives**
- **Working Group Process**
- **US 113 Corridor Vision, Goals and Objectives**
- at Tonight's **US 113 Corridor - Working Group Focus Areas**
 - **US 113 Corridor Cultural Resources**
 - **Population Growth & Land Use Changes**
 - **Current Travel Patterns and Future Travel Forecasting**
 - **Sussex County Transit Services**
 - Milford Area Resources
 - Milford Area Conceptual Alternatives
 - **Georgetown Area Resources**
 - **Georgetown Area Conceptual Alternatives**
 - Millsboro-South Area Resources
 - Millsboro-South Area Conceptual Alternatives
 - **Southern Kent / Sussex Transportation Projects**
 - **Next Steps / Thank You**



Public Workshop



- **Welcome / Workshop Purpose / Community Involvement**
- 2 Study Background
- 3 Study Schedules / Study Process / Agency Coordination
- 4 Study Areas Purpose and Need / Range of Alternatives



- **5** Working Group Process
- (6) US 113 Corridor Vision, Goals and Objectives
- 7 US 113 Corridor Working Group Focus Areas
- (8) US 113 Corridor Cultural Resources
- Population Growth & Land Use Changes
- (10) Current Travel Patterns and Future Travel Forecasting
- (11) Sussex County Transit Services
- 12 Milford Area Resources
- (13) Milford Area Conceptual Alternatives
- (14) Georgetown Area Resources
- **Georgetown Area Conceptual Alternatives**
- (16) Millsboro-South Area Resources
- Millsboro-South Area Conceptual Alternatives
- 18 Southern Kent / Sussex Transportation Projects
- 19 Next Steps / Thank You



Welcome / Public Outreach

- Public Outreach Effort
 - Listening Tour and Stakeholder Interviews
 - Public Workshops
 - 3 Working Groups Appointed
 - Milford
 - Georgetown
 - Millsboro-South
 - Meeting with various interest groups
 - Subsequent meetings with those most affected by alternatives
- Video
- Website
 - www.deldot.net/static/projects/us113
- Phone number / Fax Number
 - 1-800-652-5600 (in DE) or 302-760-2080
 - Fax: 302-739-2092
- E-mail address
 - public-relations@mail.dot.state.de.us



See Display Board Nos. 1 and 5

113/US 113 NORTH SOUTH STUDY Public v Summary of Interviews & Workshops

- **Extensive development is planned along US 113**
- Development is way ahead of our highways
- Development and transportation need to be better coordinated
- The towns and counties want to work closer with DelDOT to address issues
- If we don't act now, US 113 could end up with problems like those on Route 1
- As a result of the rapid pace of development, highway options will become fewer and more expensive



See Display Board No. (1) and Handouts

113 US 113 NORTH STUDY Summary of Interviews & Workshops

- Improvements to US 113 should be kept as close to current US 113 as possible
- Balance local, through and resort traffic
- There are serious congestion and safety problems on east-west routes
- Different solutions need to be applied in different locations
- Address impacts on existing businesses
- Identify and protect needed rights-of-way
- Decide on a plan and stick to it!



See Display Board No. (1) and Handouts

Public Workshop



2 Study Background



(4) Study Areas Purpose and Need / Range of Alternatives

5 Working Group Process

(6) US 113 Corridor - Vision, Goals and Objectives

(7) US 113 Corridor - Working Group Focus Areas

(8) US 113 Corridor - Cultural Resources

Population Growth & Land Use Changes

(10) Current Travel Patterns and Future Travel Forecasting

(11) Sussex County Transit Services

12 Milford Area Resources

Milford Area Conceptual Alternatives

(14) Georgetown Area Resources

Georgetown Area Conceptual Alternatives

(16) Millsboro-South Area Resources

Millsboro-South Area Conceptual Alternatives

18 Southern Kent / Sussex Transportation Projects

19 Next Steps / Thank You



113 US 113 NORTH/SOUTH STUDY

Traffic & Safety – Community – Environmental & Land Use

Understanding Traffic and Safety

- Use Existing Data & Supplement
 - weekday commuters
 - weekend/seasonal
 - local / regional
- Understand What & Where
 - local congestion
 - regional bottlenecks
- Understand Safety Factors
 - statistics
 - reports
 - firsthand knowledge

Understanding Community Issues

- Identify Stakeholders
- Listening Tour / Interviews
- Public Workshops
- Groups with Special Interests
- Overall Community
- Document Key Community Themes

Understanding Environmental Resources & Land Use

- Environmental Resources
- Land Use
- Environmental Process (MATE)
- Permits

Resource Agencies Working Groups General Public



- Purpose and Need
- Project Vision, Goals and Objectives
 - Short-Term Operational Improvements
- Mid-Term Improvements (CTP)
- Longer-Term Improvements
- Alternatives Development / Assessment
- Detailed Alternatives / Assessment
- Alternative (Preferred) / Draft Environmental Documents
- Selected Alternative / Final Environmental Documents
- Implementation Program of Improvements

See Display
Board No. 3



Public Workshop

"MATE" Environmental Streamlining

1. Transportation Planning (Completed)

Process

- 2. Scoping (Completed)
 - 3. Purpose and Need (Draft Completed)
 - 4. Alternatives Development (Underway)
 - 5. Detailed Alternatives Analysis and Draft Environmental Document
 - 6. Identification of Preferred Alternative and Conceptual Mitigation Plan
 - 7. Final Environmental Document
 - 8. Record of Decision
 - 9. Project Design and Final Minimization and Mitigation Coordination

Effort

Products

- 10. Final Permit Decision
 - 11. Project Implementation and Monitoring

See Display Board No.



Transportation Planning

Early coordination / information sharing with agencies, balance purpose / need with impacts to Community / environment, provides Consistency between land use / transportation.

Completed:

- Sussex County North-South Transportation Feasibility Study (Presented to JPR, DNREC and SHPO)
- · Sussex County Long Range Transportation Plan
 - (State, County and Federal Agencies involved during plan development)
- . Sussex County Comprehensive Land Use Plan (State Agencies involved during plan development process)

Scoping

- Agency Consultation / Roles, Critical Issues, Permits, Assessment Methodologies, Consulting Parties (Section 106), Listening Tour / Identify / Organize Community Information & Involvement, Secure and Evaluate Traffic, Safety, Environmental Resources, Land Use Data.
- Review range of alternatives from original study
- · Understanding of US 113 Project
- · Identification of Immediate Operational Improvements

Project Purpose and Need

- Develop Draft Purpose and Need with Agency and Public Input and Comments
- Request Agency Concurrence in Purpose and Need
- Continue Environmental Inventory
- Approved Purpose and Need Document **Products**
 - Criteria to Develop and Evaluate Alternatives (Goals and Objectives)
 - Define 404 Purpose (Corps of Engineers)
 - Identify / Review Cultural Resources in Corridor

Alternatives Development

- Develop full-range of improvement concepts
- Identify avoidance, minimization, mitigation measures
- Define Area of Potential Effects
- Preliminary Assessment of Effects
- Develop Stakeholder Consensus
- Narrow Range of Alternatives using criteria developed in Step 3
- Improvement Concepts for US 113 corridor and Assessment of Effects
- · Improvement Concepts recommended in Detailed Analysis
- · Possible "breakout" of short-term improvements careful with compatibility with mid- and long-term improvements – accelerate to Steps 6-11



Public Workshop

- Welcome / Workshop Purpose / Community Involvement
- 2 Study Background
- (3) Study Schedules / Study Process / Agency Coordination
- 4 Study Areas Purpose and Need / Range of Alternatives
- **5** Working Group Process
- US 113 Corridor Vision, Goals and Objectives
 - 7 US 113 Corridor Working Group Focus Areas
 - (8) US 113 Corridor Cultural Resources
 - Population Growth & Land Use Changes
 - **10** Current Travel Patterns and Future Travel Forecasting
 - **11** Sussex County Transit Services
 - (12) Milford Area Resources
 - 13 Milford Area Conceptual Alternatives
 - (14) Georgetown Area Resources
 - **Georgetown Area Conceptual Alternatives**
 - (16) Millsboro-South Area Resources
 - Millsboro-South Area Conceptual Alternatives
 - **Southern Kent / Sussex Transportation Projects**
 - 19 Next Steps / Thank You



Vision, Goals and Objectives

- Vision = Desired Future
- Goals and Objectives = Guide for Developing and Evaluating Alternatives
- Vision, Goals and Objectives considered:
 - Results of Listening Tour and Workshops
 - Georgetown Comprehensive Plan
 - Sussex County Comprehensive Plan
 - Sussex County Long Range Transportation Plan
 - DelDOT's Long Range Transportation Plan
 - Delaware's Strategies for State Policies and Spending
 - Livable Delaware Initiatives



See Display Board No. 6 and Handouts

Public Workshop

- 1) Welcome / Workshop Purpose / Community Involvement
- 2 Study Background
- (3) Study Schedules / Study Process / Agency Coordination
- 4 Study Areas Purpose and Need / Range of Alternatives
- **5** Working Group Process
- 6 US 113 Corridor Vision, Goals and Objectives
- 7 US 113 Corridor Working Group Focus Areas



- **8** US 113 Corridor Cultural Resources
- Population Growth & Land Use Changes
- **10** Current Travel Patterns and Future Travel Forecasting
- **11** Sussex County Transit Services
- (12) Milford Area Resources
- 13 Milford Area Conceptual Alternatives
- (14) Georgetown Area Resources
- **Georgetown Area Conceptual Alternatives**
- (16) Millsboro-South Area Resources
- Millsboro-South Area Conceptual Alternatives
- 18 Southern Kent / Sussex Transportation Projects
- 19 Next Steps / Thank You



June 9, 2004

Cultural & Historic Resources

Section 106 of the National Historic Preservation Act -Section 4(f) of the Federal Transportation Act


- **National Register Properties**
 - Buildings, Structures, Objects, and Archeological Sites
- **National Register Districts**
- **Cultural Resource Survey (CRS) Properties**
 - Buildings, Structures, Objects, and Archeological Sites
- **CRS Properties (Inventory In Progress)**
 - **Previously Surveyed Cultural Resource Areas**
 - **Cemeteries**







Cultural & Historic Resources





See Display Board No. (8)



Public Workshop

- 1 Welcome / Workshop Purpose / Community Involvement
- 2 Study Background
- (3) Study Schedules / Study Process / Agency Coordination
- 4 Study Areas Purpose and Need / Range of Alternatives
- **5** Working Group Process
- 6 US 113 Corridor Vision, Goals and Objectives
- 7 US 113 Corridor Working Group Focus Areas
- (8) US 113 Corridor Cultural Resources
- 9 Population Growth & Land Use Changes
- **10** Current Travel Patterns and Future Travel Forecasting
- **11)** Sussex County Transit Services
- 12 Milford Area Resources
 - Milford Area Conceptual Alternatives
- Georgetown Area Resources
 - (15) Georgetown Area Conceptual Alternatives
- Millsboro-South Area Resources
 - Millsboro-South Area Conceptual Alternatives
 - Southern Kent / Sussex Transportation Projects
 - 19 Next Steps / Thank You



Other Resources in Project Area

- Planning Information / Community Facilities
- **Land Use**
- Socio-Economic
- **Wetlands / Aquatic**
- **Protected Lands Resources**
- **Terrestrial**










Other Resources in Project Area





See Display Boards No. (12) (14) and (16)







113 US 113 NORTH/SOUTH STUDY Public W Environmental Inventory Summary

- Many Significant Resources in Project Area
- Unfortunately, 100% Avoidance is Impossible
- The Challenge is to Balance Impacts to All Resources
- **Results in "Least Impactive Alternative"**
- Cooperative and Coordinated Effort between Working Group / DelDOT / Sussex County / Local **Governments / Environmental Resource Agencies / General Public**



Public Workshop

- 1 Welcome / Workshop Purpose / Community Involvement
- 2 Study Background
- (3) Study Schedules / Study Process / Agency Coordination
- 4 Study Areas Purpose and Need / Range of Alternatives
- **5** Working Group Process
- 6 US 113 Corridor Vision, Goals and Objectives
- 7 US 113 Corridor Working Group Focus Areas
- (8) US 113 Corridor Cultural Resources
- Population Growth & Land Use Changes
- **10** Current Travel Patterns and Future Travel Forecasting
- (11) Sussex County Transit Services
- 12 Milford Area Resources
- 13 Milford Area Conceptual Alternatives
 - 14 Georgetown Area Resources
- Georgetown Area Conceptual Alternatives
 - (16) Millsboro-South Area Resources
- Millsboro-South Area Conceptual Alternatives
 - **18** Southern Kent / Sussex Transportation Projects
 - 19 Next Steps / Thank You



20

113 US 113 NORTH/SOUTH STUDY ON-Alignment - Conceptual **Alternatives**





See Display Boards No. (13) (15) and (17)

June 9, 2004

US 113 Corridor Studies

- FIRST: Along existing US 113 "On-Alignment"
 - Toolbox
 - Examples
- THEN: If "On-Alignment" impacts are deemed too severe "Off-Alignment / Bypass"
 - Potential Corridors



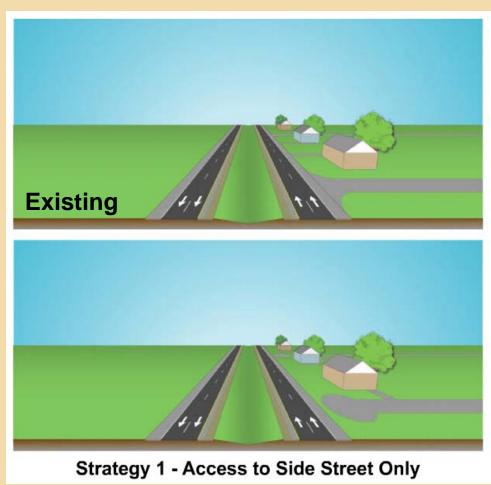
113 US 113 NORTH/SOUTH STUDY On-Alignment - Tool Box **Strategies**

- #1 Access to Side Road
- #2 2-Way Frontage Road
- # 2A 1-Way Frontage Roads
- # 3A&B Frontage Roads on Existing Lanes
 - # 4 Rear Access Roads
 - # 5 Internal Access Roads



113 US 113 NORTH/SOUTH STUDY On-Alignment - Tool Box

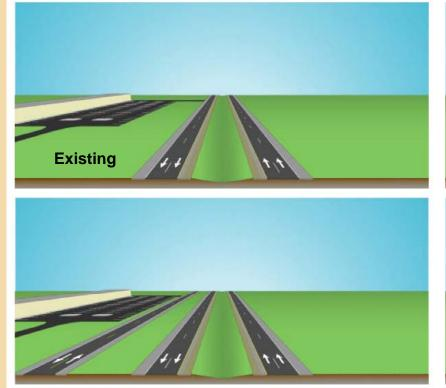
Strategy 1 - Access to Side Street Only




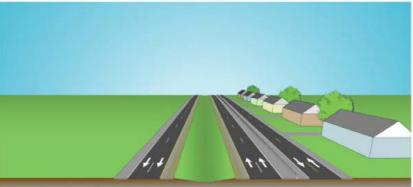


113 US 113 NORTH/SOUTH STUDY On-Alignment - Tool Box

Strategy 2A - Two-Way Frontage Road







Strategy 2A - Two-Way Frontage Road


March 2004




24 June 9, 2004

113 US 113 NORTHSOUTH STUDY On-Alignment - Tool Box

Strategy 2B - One-Way Frontage Roads



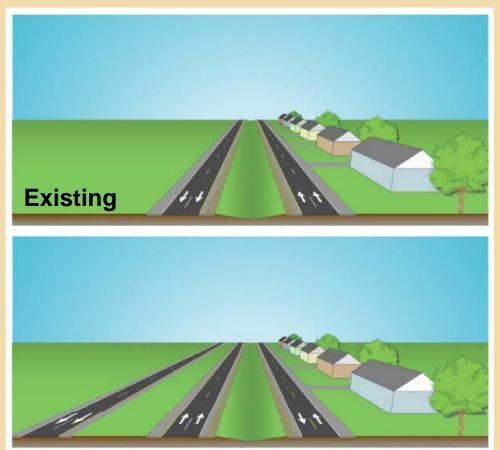






113 US 113 NORTH/SOUTH STUDY Public We On-Alignment - Tool Box

Strategies Strategy 3A - Frontage Road On Existing Lanes








113 US 113 NORTHSOUTH STUDY On-Alignment - Tool Box

Strategies Strategy 3B - Frontage Road On Existing Lanes







Strategy 3B - Frontage Road On Existing Lanes



113 US 113 NORTH/SOUTH STUDY Public Wood On-Alignment - Tool Box

Strategies Strategy 4 - "Backage" Road Behind Properties







Strategy 4 - "Backage" Road Behind Properties

113 US 113 NORTH/SOUTH STUDY On-Alignment - Tool Box

Strategies Strategy 5 - Access Road Through Properties



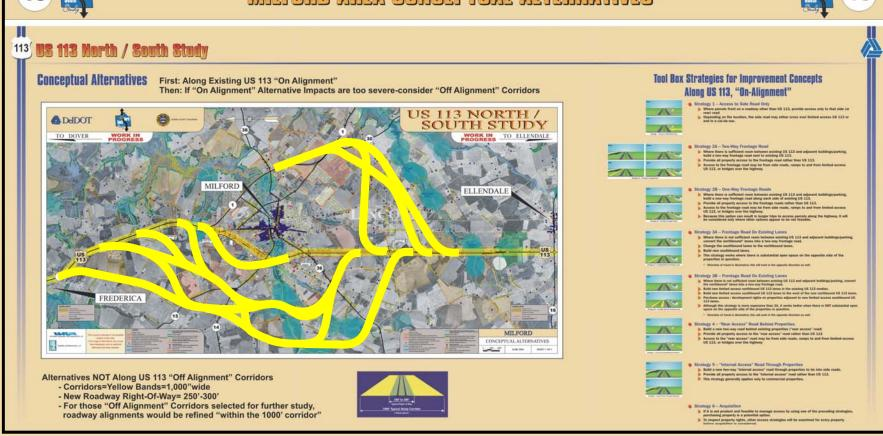


113 US 113 NORTH/SOUTH STUDY OFF-Alignment - Conceptual **Alternatives**



ILEORO AREA GONGEPTUAL ALTERNATIVES





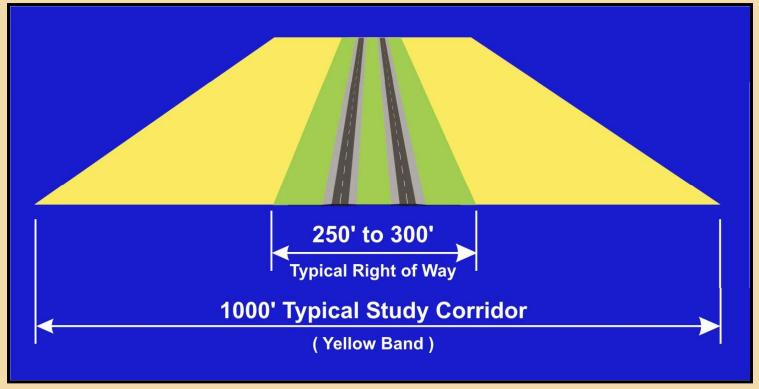


See Display Boards No. (13) (15) and (17)

30 June 9, 2004

Corridor Studies + Off-Alignment

1,000-foot Corridor Study Width vs. Potential Roadway Right-of-Way width



Straight/Tangent Roadway Shown – Roadway could be curvilinear and shifted within the study corridor to minimize impacts
June 9, 2004



Public Workshop

- 1 Welcome / Workshop Purpose / Community Involvement
- 2 Study Background
- (3) Study Schedules / Study Process / Agency Coordination
- (4) Study Areas Purpose and Need / Range of Alternatives
- **5** Working Group Process
- 6 US 113 Corridor Vision, Goals and Objectives
- 7 US 113 Corridor Working Group Focus Areas
- (8) US 113 Corridor Cultural Resources
- Population Growth & Land Use Changes
- (10) Current Travel Patterns and Future Travel Forecasting
- **11** Sussex County Transit Services
- (12) Milford Area Resources
- Milford Area Conceptual Alternatives
- 14 Georgetown Area Resources
- 15 Georgetown Area Conceptual Alternatives
- **Millsboro-South Area Resources**
- Millsboro-South Area Conceptual Alternatives
- **18** Southern Kent / Sussex Transportation Projects
- 19 Next Steps / Thank You

Other Transportation Projects





SOUTHERN KENT / SUSSEX TRANSPORTATION PROJECTS



18

113 US 112 North / South Study

Capital Transportation Program (CTP)

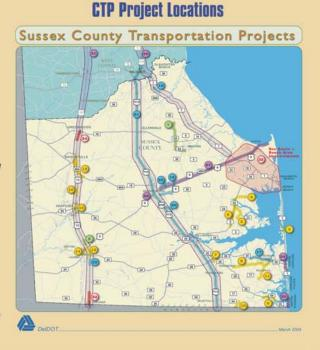
DelDOT's Capital Transportation Program is the capital spending plan for the next six years. The plan for Fiscal Year's '05 to '10 will be adopted this Summer. This program supports the Governor's Livable Delaware initiative and fulfills DelDOT's mission:

To provide a safe, efficient and environmentally sensitive transportation network that offers a variety of convenient and cost-effective choices for the movement of people and goods.

The program is grouped into four major funding categories:

- Road System (improvements to the state's roads and bridges)
- Grants and Allocations (includes Municipal Street Aid Fund allocated to all 57 municipalities in the state for a variety of maintenance work and the Community Transportation Fund allocated by legislators for various projects in their districts)
- Transit System (investments in transit services including buses, rail rolling stock, maintenance and other facilities, transit shelters and other assets supporting all modes of operation)
- Support Systems (all other investments in the transportation network including facilities, equipment, information systems, etc.).

The Fiscal Year '04 -'09 CTP includes over \$376 Million for Southern Kent and Sussex Counties.



CTP Projects









OTHER PROJECTS

- BOUTE I BEACH AREA IMPROVEMENTS (SEE ROUTE I BEACH AREA MAN
- US 13. GREENWOOD SERVICE ROAD (BY OTHER



Public Workshop

- 1 Welcome / Workshop Purpose / Community Involvement
- 2 Study Background
- (3) Study Schedules / Study Process / Agency Coordination
- 4 Study Areas Purpose and Need / Range of Alternatives
- **5** Working Group Process
- 6 US 113 Corridor Vision, Goals and Objectives
- (7) US 113 Corridor Working Group Focus Areas
- (8) US 113 Corridor Cultural Resources
- Population Growth & Land Use Changes
- (10) Current Travel Patterns and Future Travel Forecasting
- (11) Sussex County Transit Services
- (12) Milford Area Resources
- Milford Area Conceptual Alternatives
- **14** Georgetown Area Resources
- 15 Georgetown Area Conceptual Alternatives
- 16 Millsboro-South Area Resources
- Millsboro-South Area Conceptual Alternatives
- **Southern Kent / Sussex Transportation Projects**



Next Steps / Thank You

June 9, 2004 34

Next Steps

Jun: Public Workshops (3)

Jul – Sep: Project Team develops Preliminary Alternatives and

Assessment of Effects

Jul: Project Team updates the Resource Agencies on

Public Workshop Results and Conceptual

Alternatives

Sep: Working Groups Reconvene – provide input on

Preliminary Alternatives / Assessment of Effects

Oct: Resource Agencies provide input on Preliminary

Alternatives and Assessment of Effects

Nov: Public Workshops – Preliminary Alternatives /

Assessment of Effects



Tonight's Workshop

Handouts available


- Listening Tour & October 2003 Public Workshop Comments
- Vision, Goals & Objectives
- Project Purpose and Need
- Working Groups' comments on Conceptual Alternative

Work Tables – Conceptual Alternatives

- Your input and comments are encouraged
- Do you like or dislike the Conceptual Alternative presented?
- What are the reasons for your preference?
- Do you have a better solution?
- Draw your own alternative



THANK YOU! for **Your Participation** in Tonight's Workshop



summer in the Development of Preliminary Alternatives

 Present Preliminary Alternatives to the Resource Agencies, the Working Groups, and the Public in the Fall

