



US 113 North / South Study

November 2004

Milford

PURPOSE

- To preserve mobility for local residents and businesses
- To accommodate planned economic growth in the Milford Area
- To develop transportation improvements that accommodate the anticipated growth in local, seasonal and through traffic

N E

- The January 2003 Sussex County Comprehensive Plan identifies the need:
 - To increase capacity on US 113
 - To accommodate through and local traffic
 - To assure viability for agriculture
 - To expand travel alternatives, where feasible
 - To improve US 113 as an emergency evacuation route
- The Kent County Comprehensive Plan Update identifies the need to improve operating conditions on US 113 in designated growth areas
- The City of Milford 2003 Comprehensive Plan Update identifies the need for study of an eastern and western bypass

Range of Alternatives

Modifications to Existing US 113

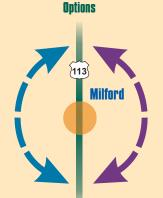
or

New Highway Segment(s) to the East or West of US 113

or

No Build

West Side "Off-Alignment" Corridors



Along US 113 "On Alignment"

> East Side "Off-Alignment" Corridors

N E E





US 113 North / South Study

November 2004

Ellendale

PURPOSE

- To preserve mobility for local residents and businesses
- To accommodate growth in the Ellendale Area consistent with Ellendale's developing Comprehensive Plan
- To develop transportation improvements in the existing US 113 corridor that accommodate anticipated growth in local, seasonal and through traffic

N E E D

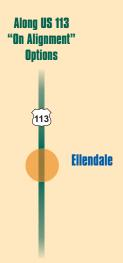
- To take advantage of the relative lack of development in the Ellendale Study Area
- To protect and enhance the Redden State Forest
- **●** To be consistent with 2003 Sussex County Comprehensive Plans

Range of Alternatives

Modifications to Existing US 113

or

No Build







US 113 North / South Study

November 2004

Georgetown

PURPOSE

- To preserve mobility for local residents and businesses
- To develop transportation improvements that reduce congestion and accommodate anticipated growth in local, seasonal and through traffic
- To accommodate planned and future economic growth in the Georgetown Area

N E E D

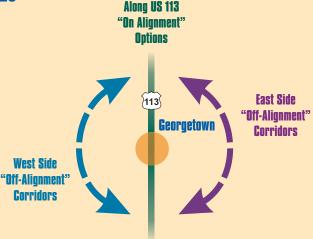
- To address existing and future traffic capacity along existing US 113 in the near-, mid- and long-term
- To address high accident locations along existing US 113

Georgetown-South Area Study Purpose and Need

Range of Alternatives

Modifications to Existing US 113
 or
New Highway Segment(s) to
 the East or West of US 113
 or

No Build







US 113 North / South Study

November 2004

Millsboro-South

PURPOSE

- To preserve mobility for local residents and businesses
- To develop transportation improvements that reduce congestion and accommodate anticipated growth in local, seasonal and through traffic
- To accommodate planned and future economic growth in the Millsboro-South Area

NEED

- To address existing and future traffic capacity along existing US 113 in the near-, mid- and long-term
- To address high accident locations along existing US 113

Range of Alternatives

Modifications to Existing US 113

01

New Highway Segment(s) to the East or West of US 113

or

No Build

